

Public Agenda Briefing Forum

10 May 2022



Our Vision



Connected Communities, Valuing Nature and Creating our Future Together

Core Values

Service: We demonstrate a 'can do' attitude, we listen, we understand, and we go above and beyond when we serve others.

Professionalism: We look, speak, act & do what it takes to show others we are reliable, respectful and competent.

Quality: We think clearly, plan mindfully, act decisively, measure carefully and review regularly everything we do.

Aspirational Values

Courage: We make brave decisions and take calculated risks to lead us to a bold and bright future. We show courage in our pursuit for the protection of the environment, for the well being of our people and to support the economy.

Diversity: We challenge ourselves by keeping our minds open and looking for all possibilities and opportunities.

Innovation: We believe in a workplace where you're safe to try new things—where we can push the boundaries of the norm and learn from things that don't always go according to plan. We strive for a just and blameless culture that respects people as individuals and paves the way to genuine learning and improvement.

Our simple guiding principle will be to ensure everything we do will make the City of Kalamunda socially, environmentally and economically sustainable.

kalamunda.wa.gov.au



INFORMATION FOR THE PUBLIC ATTENDING PUBLIC AGENDA BRIEFING

Agenda Briefing Forums will involve Elected Members, employees as determined by the Chief Executive Officer and external advisors (where appropriate) and will be open to the public. **The Briefing Session will the held at the City of Kalamunda commencing at 6.30pm**.

Agenda Briefing Forums will provide the opportunity for Elected Members to be informed and seek additional information on matters prior to the presentation of such matters to the next Ordinary Council Meeting for formal consideration and decision.

Acknowledgement of Traditional Owners

We wish to acknowledge the traditional custodians of the land we are meeting on, the Whadjuk Noongar people. We wish to acknowledge their Elders' past, present and future and respect their continuing culture and the contribution they make to the life of this City and this Region.

Emergency Procedures

Please view the position of the Exits, Fire Extinguishers and Outdoor Assembly Area as displayed on the wall of Council Chambers.

In case of an emergency follow the instructions given by City Personnel.

We ask that you do not move your vehicle as this could potentially block access for emergency services vehicles.

Please remain at the assembly point until advised it is safe to leave.

INDEX

1.	Official Opening	6
2.	Attendance, Apologies and Leave of Absence	6
3.	Declarations of Interest	6
4.	Announcements by the Member Presiding Without Discussion	
5.	Public Question Time	
6.	Public Statement Time	
7.	Public Submissions Received in Writing	
8.	Petitions Received	
9.	Confidential Items Announced But Not Discussed	
10.	Reports to Council	
	10.1.1. High Wycombe South Residential Precinct Local Structure Plan Amendment – Report and Recommendations to the Western Australian Planning Commission	
	10.1.2. Kalamunda Activity Centre Plan - Proposed Local Planning Scheme Amendment N 106 and Draft Local Planning Policy 30 - Built Form Design Guidelines	
	10.2. Asset Services Reports	.42
	10.2.1. Kalamunda Environmental and Sustainability Advisory Committee - Recommendations for Consideration - March 2022	.42
	10.2.2. Zig Zag Scenic Drive - Outcomes of Recent Trial	.48
	10.3. Corporate Services Reports	57
	10.3.1. Public Art Masterplan - Adoption for the Purposes of Public Advertising	
	10.3.2. Proposed Permanent Road Closure: Portion of Courtney Place, Wattle Grove	62
	10.3.3. RFT 2203 Supply of Datacentre Services	
	10.4. Office of the CEO Reports	.75
	10.4.1. Request for Naming of Park - Mr Noel Morich	75
	10.4.2. Aged Care Services in Kalamunda - Future Direction	.80
11	Closure	00

1. Official Opening

2. Attendance, Apologies and Leave of Absence

3. Declarations of Interest

3.1. Disclosure of Financial and Proximity Interests

- a. Members must disclose the nature of their interest in matter to be discussed at the meeting. (Section 5.56 of the *Local Government Act* 1995.)
- b. Employees must disclose the nature of their interest in reports or advice when giving the report or advice to the meeting. (Section 5.70 of the *Local Government Act 1995*.)

3.2. Disclosure of Interest Affecting Impartiality

a. Members and staff must disclose their interest in matters to be discussed at the meeting in respect of which the member or employee had given or will give advice.

4. Announcements by the Member Presiding Without Discussion

5. Public Question Time

Public questions will be allowed and received following the presentation of the report.

6. Public Statement Time

Public statements will be allowed and received following the presentation of the report.

7. Public Submissions Received in Writing

8. Petitions Received

9. Confidential Items Announced But Not Discussed

9.1 10.1.1 High Wycombe South Residential Precinct Local Structure Plan
Amendment – Report and Recommendations to the Western Australian
Planning Commission - Confidential Submitters List

Reason for Confidentiality: Local Government Act 1995 (WA) Section 5.23 (2) (b) - "the personal affairs of any person."

9.2 10.1.2 Kalamunda Activity Centre Plan - Local Planning Scheme Amendment No. 106 - Confidential Attachment - Submitter Details

Reason for Confidentiality: Local Government Act 1995 (WA) Section 5.23 (2) (b) - "the personal affairs of any person."

9.3 10.2.2 Proposed Permanent Road Closure: Portion of Courtney Place, Wattle Grove – Confidential Attachments

Reason for Confidentiality: Local Government Act 1995 (WA) Section 5.23 (2) (b) - "the personal affairs of any person.

9.4 10.2.3 RFT 2203 Supply of Datacentre Services - Tender Evaluation Report

Reason for Confidentiality: Local Government Act 1995 (WA) Section 5.23 (2) (c) - "a contract entered into, or which may be entered into, by the local government and which relates to a matter to be discussed at the meeting."

10. Reports to Council

10.1. Development Services Reports

10.1.1. High Wycombe South Residential Precinct Local Structure Plan Amendment – Report and Recommendations to the Western Australian Planning Commission

Declaration of financial / conflict of interests to be recorded prior to dealing with each item.

Previous OCM14/2015, SCM 05/2015, OCM 15/2017, OCM

Items 280/2019, SCM 67/2018, SCM 231/2018, SCM 232/2018,

OCM 280/2019 and OCM 243/2019 and OCM 304/2021

Directorate Development Services
Business Unit Strategic Planning

File Reference PG-STU-035

Applicant City of Kalamunda

Owner Various

Attachments

- High Wycombe South Residential Precinct Local Structure Plan Amendment Report - Volume 1 -Marked up changes (As Advertised) [10.1.1.1 - 257 pages]
- 2. High Wycombe South Residential Precinct Local Structure Plan Amendment Report Volume 2 Marked up changes (As Advertised) [10.1.1.2 850 pages]
- 3. High Wycombe South Residential Precinct Local Structure Plan Map (Approved 2020) [**10.1.1.3** 1 page]
- 4. High Wycombe South Residential Precinct Local Structure Plan Amendment Modified Structure Plan Map (As Advertised) [10.1.1.4 1 page]
- High Wycombe South Residential Precinct
 Development Plan Map (Approved 2020) [10.1.1.5 1 page]
- 6. High Wycombe South Residential Precinct Local Structure Plan Amendment Modified Development Plan Map (As Advertised) [10.1.1.6 1 page]
- 7. High Wycombe South Residential Precinct Local Structure Plan Amendment Summary of Modifications (As Advertised) [10.1.1.7 3 pages]
- Draft Forrestfield North Transit Oriented
 Development Precinct Activity Centre Structure Plan
 Map [10.1.1.8 1 page]

- 9. High Wycombe South Residential Precinct Structure Plan Amendment Schedule of Submissions [10.1.1.9 50 pages]
- High Wycombe South Residential Precinct Structure Plan Amendment - Schedule of Recommended Modifications [10.1.1.10 - 2 pages]

Confidential Attachment 1. Confidential Submitters List

Reason for Confidentiality: Local Government Act 1995 (WA) Section 5.23 (2) (b) - "the personal affairs of any person."

TYPE OF REPORT

Advocacy When Council is advocating on behalf of the community to

another level of government/body/agency

Executive When Council is undertaking its substantive role of direction

setting and oversight (e.g. accepting tenders, adopting plans

and budgets

Information For Council to note

Legislative Includes adopting Local Laws, Town Planning Schemes and

Policies. When Council determines a matter that directly impacts a person's rights and interests where the principles of

natural justice apply. Examples include town planning

applications, building licences, other permits or licences issued under other Legislation or matters that could be subject to appeal to the State Administrative Tribunal

STRATEGIC PLANNING ALIGNMENT

Kalamunda Advancing Strategic Community Plan to 2031

Priority 2: Kalamunda Clean and Green

Objective 2.1 - To protect and enhance the environmental values of the City.

Strategy 2.1.4 - Increasing and protecting local biodiversity and conservation, wherever possible, through integrating ecosystem and biodiversity protection into planning processes including schemes policies and strategies.

Priority 3: Kalamunda Develops

Objective 3.1 - To plan for sustainable population growth.

Strategy 3.1.1 - Plan for diverse and sustainable activity centres, housing, community facilities and industrial development to meet future growth, changing social, economic and environmental needs.

Priority 3: Kalamunda Develops

Objective 3.2 - To connect community to key centres of activity, employment and quality amenities.

Strategy 3.2.2 - Develop improvement plans for City assets such as parks, community facilities, playgrounds to meet the changing needs of the community.

Strategy 3.2.3 - Provide and advocate for improved transport solutions and better connectivity through integrated transport planning.

Priority 3: Kalamunda Develops

Objective 3.3 - To develop and enhance the City's economy.

Strategy 3.3.2 - Attract and enable new investment opportunities.

Strategy 3.3.3 - Plan for strong activity centres and employment areas to meet the future needs of the community, industry, and commerce.

Priority 3: Kalamunda Develops

Objective 3.4 - To be recognised as a preferred tourism destination. **Strategy 3.4.1** - Facilitate, support and promote, activities and places to visit.

EXECUTIVE SUMMARY

- The purpose of this report is for Council to consider recommendations to the Western Australian Planning Commission (WAPC) on the High Wycombe South (formerly known as Forrestfield North) Residential Precinct Local Structure Plan Amendment (LSP Amendment).
- The proposed LSP Amendment will align with the spatial layout of the Transit Orientated Development Activity Centre Structure Plan (TOD ACSP) and have regard for projected residential and commercial yields and traffic investigations undertaken since the adoption of the LSP by the WAPC in July 2020.
- 3. During public advertising of the LSP Amendment, a total of 19 written submissions were received, comprising ten objections (including comments and alternative proposals) from or on behalf of landowners, and nine submissions from servicing agencies, public authorities or stakeholders. All submissions and the City's responses are included in the Schedule of Submissions (see Attachment 9), with submitter details included in Confidential Attachment 1.

- 4. Further to the proposed modifications as advertised, additional modifications are recommended to the LSP Amendment following consideration of submissions and further assessment, these are included in the Schedule of Recommended Modifications (see Attachment 10).
- 5. The advertised and recommended modifications will result in flow-on changes to the LSP report (Volume 1) and technical appendices (Volume 2) in Attachments 1 and 2, which will be updated in conjunction with the WAPC's consideration of the LSP Amendment.
- 6. It is recommended that Council endorse the recommendation for the WAPC to approve the LSP Amendment subject to the Schedule of Recommended Modifications included in Attachment 10, and forward the LSP Amendment to the Department of Planning, Lands and Heritage for determination by the WAPC.

BACKGROUND

7. **Land Details:**

Land Area:	117.8ha (1,178,000m²)
Local Planning Scheme Zone:	Urban Development
	Additional Uses 19 and 20
Metropolitan Regional Scheme Zone:	Urban
	Parks and Recreation
	Bush Forever

8. **Locality Plan:**

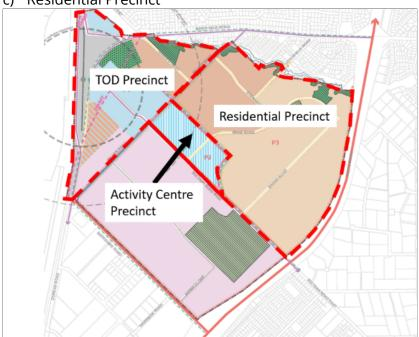


9. The High Wycombe South Residential Precinct LSP area is located within the suburb of High Wycombe, and generally bounded by Sultana Road West to the south, Roe Highway to the east, Poison Gully Creek to the north and Milner Road to the west.

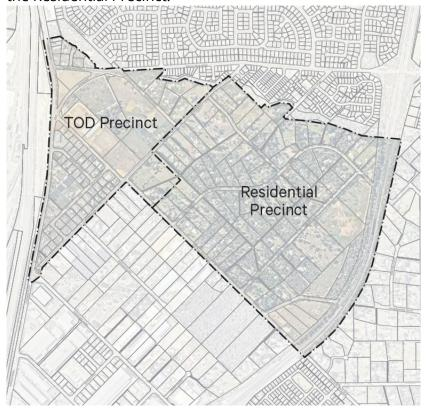
10. Relevant Key Decisions and Planning Processes relating to the Residential Precinct

In June 2014, the State Government announced its decision to proceed with the Forrestfield-Airport Link (FAL) project and subsequently requested the City to investigate land use opportunities, including the preparation of a District Structure Plan (DSP), around the future High Wycombe train station.

- 11. In late 2014, the City commissioned the preparation of a DSP to identify new land use opportunities, guide the urban structure, vision, and objectives of future urban development for the area, arising from the FAL project and High Wycombe Station.
- 12. In September 2016, the Forrestfield North DSP was approved by the WAPC. The DSP required further detailed investigations to be undertaken to articulate the vision and objectives during the detailed planning phase and through the preparation of LSPs.
- 13. In February 2017, the City commenced the preparation of detailed planning for the three precincts shown in the DSP below:
 - a) TOD Precinct
 - b) Activity Centre Precinct
 - c) Residential Precinct



14. The three precincts were subsequently reduced to two precincts to enable efficiencies in the preparation of the planning framework, with the Activity Centre Precinct P2 divided and amalgamated into the TOD Precinct and the Residential Precinct.



- 15. In April 2018, the Council resolved to adopt a draft Residential Precinct LSP for the purpose of public advertising.
- 16. In September 2018, Amendment 75 to Local Planning Scheme No. 3 (LPS 3) was gazetted, which rezoned the High Wycombe South Project Area to Urban Development. This established the zone for which LSPs would be prepared to designate land use, coordinate development and infrastructure, and establish the overall design principles for the area.
- 17. In December 2018, the Council at the Special Council Meeting endorsed the draft LSP subject to modifications. The Council also resolved to request the WAPC initiate a Metropolitan Region Scheme (MRS) amendment to rezone the properties identified for Environmental Conservation on the LSP from Urban to Parks and Recreation. Both matters were then referred to the WAPC for consideration.
- 18. On 27 July 2020 the WAPC, subject to a series of further modifications, approved the Residential Precinct LSP.

- 19. In August 2020, DevelopmentWA commenced public advertising on the draft Metronet East Redevelopment Scheme Amendment (The Redevelopment Scheme). The Redevelopment Scheme was gazetted on 25 May 2021 over the TOD Precinct area. At that time, DevelopmentWA assumed planning authority, with the following broad responsibilities:
 - a) Preparing a project vision to inform the intended outcomes for the area;
 - b) Preparing a planning framework to guide future development; and
 - c) The determination of Development Applications in the TOD Precinct.

20. **Proposed TOD Precinct Activity Centre Structure Plan**

On 12 October 2021, the Council adopted the draft TOD ACSP for the purpose of forwarding to DevelopmentWA for assessment and advertising (see Attachment 8).

- 21. The TOD ACSP provides a considered spatial layout that responds to the outcomes of all technical studies undertaken for the TOD Precinct as well as its opportunities and constraints. This layout provides the base required for DevelopmentWA to further establish the planning framework for the area, including the preparation of a Redevelopment Strategy (the Strategy) and associated Design Guidelines (Guidelines) for the Precinct.
- 22. At the time of writing this report, DevelopmentWA has advised that it intends to progress the advertising of the TOD ACSP in conjunction with its draft Redevelopment Strategy and Design Guidelines, that are currently under preparation.

23. **Proposed Residential Precinct Local Structure Plan Amendment**

The City of Kalamunda has been in regular liaison with DevelopmentWA regarding the preparation of the planning framework for the TOD Precinct. This collaborative planning approach resulted in a need to modify the Residential Precinct LSP to reflect the settled spatial layout of the TOD Precinct ACSP, and the additional technical analysis undertaken to prepare the TOD ACSP following the approval of the Residential Precinct LSP.

- 24. On 12 October 2021, the Council adopted the proposed Residential Precinct LSP Amendment for the purposes of public advertising. The LSP Amendment included the following modifications:
 - a) The name of the LSP has been modified to 'High Wycombe South.'
 - b) Amendment to the LSP boundary to reflect the extent of the METRONET East Redevelopment Scheme boundary.

- c) Amendment to the LSP Map to align with the proposed spatial layout of the TOD ACSP, which includes modifications to the TOD Connector alignment and Town Park.
- d) Modifications to the residential density bands.
- e) Updates to technical reports.
- f) Amendments to the road network.
- g) Reconfiguration of drainage areas and basins.
- h) Reference to the 'Potential Future Flyover' has been amended to 'Future Roe Highway Overpass.'

See Attachment 4 for the modified LSP Amendment as advertised and Attachment 7 for a summary of proposed LSP Amendment modifications, as advertised.

APPLICABLE LAW

- 25. <u>Planning and Development (Local Planning Schemes) Regulations 2015</u>
 The LSP Amendment is being undertaken in accordance with Schedule 2, clause 29 of the *Planning and Development (Local Planning Schemes)*Regulations 2015 (the LPS Regulations).
- 26. Public advertising of the proposed LSP Amendment was undertaken in accordance with Schedule 2, clauses 18 and 87 of the LPS Regulations.
- 27. The proposed LSP Amendment provides detailed planning for the Urban Development zone applicable to the project area pursuant to the City of Kalamunda LPS3.

APPLICABLE POLICY

- 28. <u>Directions 2031 and Beyond</u>
 - 'Directions 2031 and Beyond' is the State Government's key strategic planning document which outlines the spatial framework for the future growth of Perth and Peel for the next twenty years.
- 29. Perth and Peel @ 3.5million North-East Sub-Regional Planning Framework In March 2018, the WAPC released the Perth and Peel @ 3.5 million suite of documents, including the Sub-Regional Frameworks for comment. These documents aim to identify how the vision set out in Directions 2031 for a city of 3.5 million people by 2050 can be realised.
- 30. The North-East Sub-Regional Framework (Framework) is a spatial plan of the north-east region, which will provide guidance on strategic planning for the next 35 to 40 years. This Framework encourages a consolidated urban form that limits the identification of new greenfield areas to where they provide a logical extension to the urban form and places a greater

emphasis on urban infill and increased residential density of existing urban areas. Under this Framework, the subject site is identified as urban.

- 31. <u>Liveable Neighbourhoods</u>
 Liveable Neighbourhoods (LN) is a WAPC operation
 - Liveable Neighbourhoods (LN) is a WAPC operational policy that guides the structure planning and subdivision for greenfield and large brownfield (urban infill) sites.
- 32. The policy aims to increase support for efficiency, walking, cycling and public transport and achieving density targets amongst other matters.
- 33. State Planning Policy 7.3 Residential Design Codes

 The Residential Design Codes (R-Codes) apply to any Residential or similar zoned land that has a coding number superimposed on the Scheme Map.

 The core objective of the R-Codes is to ensure appropriate residential design and density in line with the Scheme.
- 34. The primary application of the R-Codes, as it relates to the proposed LSP area, is the reference to residential density and associated development requirements including lot size. The proposed densities must achieve minimum and average lot sizes in accordance with Table 1 and section 5.1.1 of the R-Codes. All future development must adhere to the general site and design requirements of SPP 7.3 Volume 1 and Volume 2 (Apartments) where applicable.
- 35. State Planning Policy 3.7 Planning in Bushfire Prone Areas
 State Planning Policy 3.7 (SPP 3.7) aims to ensure that all planning
 proposals have due consideration to bushfire protection requirements.
 SPP 3.7 contains objectives and policy measures relating to strategic
 planning proposals (such as the proposed LSP) in designated bushfire
 prone areas, as well as reference to the Guidelines for Planning in Bushfire
 Prone Areas.
- 36. Given that most of the project area is located within a designated bushfire prone area, a Bushfire Management Plan (BMP) was prepared by Strategen JBS&G dated October 2021. The BMP notes that bushfire risks are manageable through standard responses.
- 37. Future subdivision and/or development applications will require site specific Bushfire Management Plans to be prepared reflecting the stage of development.

38. WAPC Development Control Policy 2.3 Public Open Space in Residential Areas

Development Control Policy 2.3 (DC 2.3) establishes the requirement that 10 percent of gross subdivisible area shall be given up free of cost by a subdivider for public open space. More than the required 10 percent POS is proposed as part of the approved LSP.

39. <u>Local Planning Policy 28 – Delivery of State and Local Strategies Through</u> the Preparation of Structure Plans

The Policy guides the Council, City's officers and external stakeholders with identifying the City's responsibilities for the preparation of structure plans to achieve the implementation of the Framework and the information required to be submitted with a planning proposal.

STAKEHOLDER ENGAGEMENT

- 40. The proposed LSP Amendment was advertised in accordance with the Schedule 2, Part 4, Clause 18 of the LPS Regulations and the City's Local Planning Policy 11 Public Notification of Planning Proposals. The submission period was extended for an additional 14 days given the Christmas to New Year holiday period, with submissions invited up to and including 4 January 2022, with late submissions accepted at discretion of City staff.
- 41. The advertising methods included the following:
 - a) Letters issued to all landowners and occupiers impacted by the proposed LSP amendment (1117 letters sent);
 - b) Letters to relevant service agencies, public authorities and key stakeholders including DevelopmentWA and four adjoining local government authorities (26 letters sent);
 - c) A notice of the City's website and community engagement platform;
 - d) A notice in the local newspaper;
 - e) Documents made available at the City's Administration Centre and public libraries during normal business hours; and
 - f) A 'drop in' community information session held at the City's Administration Centre on 24 November 2021.
- 42. Landowners and interested stakeholders were also provided the opportunity to meet with the City on a one-on-one basis to discuss the proposed LSP Amendment and ask questions as to how the amendment would impact their land, and to assist landowners formulating a written submission. The City conducted five one-on-one meetings with four interested landowners and representatives.

- 43. During advertising of the LSP Amendment, a total of nineteen (19) written submissions were received comprising:
 - a) Ten (10) submissions containing objections, comments and alternate proposal from landowners or their representatives; and
 - b) Nine (9) submissions from service agencies, public authorities, and key stakeholders with technical comments.
- 44. The full submissions and officer comments are provided in the Schedule of Submissions (see Attachment 9), with submitter details and affected properties (where applicable) provided in Confidential Attachment 1.

45. **Key Issues from Consultation**

The key issues raised by community members were generally beyond the scope of the proposed LSP Amendments, and instead focused on historic issues or existing elements of the LSP approved in 2020. The following summarises the key issues raised by community members and City staff responses.

46. a) Concern regarding impacts of traffic on the local road network and nearby dwellings, and traffic calming measures including a restrictive road intersection at Milner Road and Sultana Road West.

Response - The trigger for the implementation of road upgrades will depend primarily on the rate and uptake of development. The City intends to facilitate the upgrading of roads in conjunction with the progress of development activity, and as funding and infrastructure coordination permits.

- 47. Whilst the intersection of Sultana Road West with Milner Road is located on the boundary of the Residential Precinct LSP area, it is being assessed as part of the TOD ACSP. A left-in, right-in and left-out intersection is proposed for the southern side of the Milner and Sultana Road West intersection to limit north-bound industrial traffic on Milner Road. Alternative local road access will provide vehicles an option to access Milner Road, via the future TOD Connector road, and enable north-bound access on Milner Road.
- 48. b) Concern for justification of assumptions and unacceptable staging of development.

Response - The staging of future development is dependent on a number of factors including the consolidation of development parcels, availability of services and market response to the take-up of development. Based on existing development areas in the City (i.e. Cell 9 Wattle Grove),

development usually occurs where servicing is available and phases out from there.

49. c) Concerns with the permissibility of land use, in particularly the citing of residential development in proximity to industrial development and servicing infrastructure

Response - The current LSP adopted in July 2020 identifies Residential Medium/High Density (R60-R80) plus Environment Conservation and Local Open Space (LOS) for various lots within Cell 7 on the current Development Plan. The LSP Amendment proposes to modify the Residential Density to Medium Density (R30-R60) and local open space, within new Cell 8 on the new Development Plan. Accordingly, while the amendment results in an adjustment of the density bands, the land use permissibility has not changed and therefore the Amendment does not introduce land use restrictions.

50. d) Impacts from, and proximity to, the Forrestfield/High Wycombe Stage 1
Industrial area and lack of a transition buffer.

Response - City staff are continuing to investigate, from a development compliance perspective, the issues raised concerning light industrial activities along Sultana Road West.

- A band of composite residential/light industry for properties along Sultana Road West with a direct interface to the existing Forrestfield/High Wycombe Stage 1 Industrial Area was removed from the advertised draft LSP. The change occurred due to several factors including but not limited to:
 - a) Response to submissions received.
 - b) Reconsidering the nature of transition land uses in liaison with DPLH.
 - c) Alignment of the proposed use with State Planning Policy.
 - d) The challenges with implementing composite residential and light industrial land uses.
- 52. The composite band was replaced with Residential Medium/High Density in the current LSP approved in July 2020 by the WAPC. Sultana Road West was, and still is, considered the most appropriate boundary between light industrial and residential land uses, with design treatments required at the development stage(s) to ensure an appropriate interface, pursuant to Table 3, Items 5 and 21 of the LSP Report Volume 1 and recommended modifications, discussed further below.

53. e) Suggested designation for a light industrial transition buffer area along Sultana Road and within broader Cell 8.

Response - The requested designation for a light industrial transition buffer in proximity to Sultana Road West is beyond the scope of this LSP Amendment process. As stated above, a band of composite residential/light industry along Sultana Road West was removed from the original LSP, in part due to public submissions, and replaced with Residential Medium/High Density in the current LSP approved in July 2020.

- 54. The approved LSP includes provisions to control noise and light industrial interface management for residential land uses on Sultana Road West (refer to Table 3 Conditions of Subdivision and Development in Items 5 and 21 to respectively). However, additional modifications to Table 3 are recommended in the context of submissions received, for an acoustic assessment and management plan for Item 5, and broader interface management measures, including built form outcomes for Item 21, to ensure outcomes at the development stage are based on quantified needs.
- 55. *f)* Proposed boundaries of new Cells 6 and 7 should be modified to ensure better staged development.

Response – Redefining Cells 6 and 7 to the east and west respectively of the bridle trail has merit with both Cells 6 and 7 (original or modified) contained within assumed Development Stage 1A. It is recommended that Cells 6 and 7 be modified on Plan 2: Development Plan, with Cell 6 east of the bridle trail and bounded by Stewart Road, Brae Road, and Town Square; with Cell 7 west of the bridle trail and bounded by Stewart Road, Milner Road, LSP boundary and Local Open Space.

56. g) Expected long-term timeframe for implementation for, and suitability of, a Development Contribution Plan (DCP).

Response – A report has been presented to the Council on 26 April 2022 outlining the status of the preparation of the High Wycombe South DCP. At this point in the analysis of the DCP, it appears that any future DCP is required to operate for a period of approx. 30 years from the date of gazettal of the local planning scheme amendment that introduces the DCP into LPS 3.

57. The selected timeframe of 30 years has been carefully considered to correspond to the projected build out rates for future development in the TOD Precinct ACSP and Residential Precinct LSP. The DCP would facilitate infrastructure for future development triggered over the course of 30 years in line with needs and demand assessment, modelling, and

forecasts. This will provide coordinated and equitable sharing of costs for the infrastructure required, consistent with the principles established in State Planning Policy 3.6 - Infrastructure Contributions. The 30 year time horizon aligns with existing fragmented development areas in the City (i.e. Cell 9 Wattle Grove).

58. h) Location of indicative road infrastructure on the future Primary School site limiting.

Response – Both the current LSP and proposed LSP Amendment show an indicative local street within the future primary school site in proximity to the north-eastern boundary. The exact location of the access street will be determined through more detailed phases of the planning process including the future subdivision and development of the Primary School site and future consideration of land uses on the former Brand Road Landfill site.

59. i) The limitation of land use and infrastructure reserves is inequitable and limits future development, land values and resale opportunities.

Response – The designation of land use and infrastructure requirements has been based on various technical reports, stakeholder feedback, and detailed planning and economic analysis. A DCP is proposed to provide a means of equitability sharing the cost of common infrastructure through the progressive development of the precinct.

- 60. When purchasing land, including through a DCP, the City engages an independent land valuer to determine the value of land. The value of land purchased by developers is influenced by market forces and negotiations outside of any involvement with the City.
- 61. Key Issues from Service Agencies, Public Authorities and Stakeholders

The following summarises the key issues raised by service agencies, public authorities and stakeholders and responses.

62. a) The Local Water Management Strategy requires updating and endorsement by Department of Water and Environment Regulation (DWER).

Response – The proposed LSP Amendment does not propose any significant changes to the spatial layout or urban form and stormwater outflows are expected to be commensurate with the approved LSP. As identified in the approved LWMS, storage flow locations and layouts are conceptual and will be reviewed at the Urban Water Management Plan stage. The City will continue to liaise with DWER on any required amendments to the LWMS.

63. b) The Brand Road landfill site investigation must be prioritised and undertaken by a suitably qualified Environmental Consultant and reviewed by a Mandatory Contaminated Sites Auditor with findings and remediation measures implemented, then retested, prior to development.

Response – The City is proceeding with Statutory Contaminated Sites investigations of the former landfill site as per DWER notification and in accordance with State legislation including the Contaminated Sites Act. The investigations will inform appropriate mitigation/remediation and redevelopment of recreational, educational, and residential uses when fully understood and accepted by the relevant authorities.

- 64. The City will continue liaison with the Department of Health and DWER, plus consult with the Department of Education regarding the primary school site.
- 65. c) Constraints from the Perth Airport including noise contours, airspace, communication links and NASF guidelines will influence building heights and insultation, with the Transport Noise Assessment to be updated to include aircraft issues.

Response – Assessment of transport noise will be assessed on a case-by-case basis at the time of future development, including assessment of aircraft noise pursuant to State Planning Policy 5.1 Land Use Planning in the Vicinity of Perth Airport.

66. d) Road frontages to the Primary School site to satisfy Department of Education.

Response – The local street network in proximity to the future Primary School site remains unchanged from the LSP approved by the WAPC in July 2020. The Sporting Precinct Concept Plan (Appendix 1 in Volume 1) shows the future school oval extending into the adjoining Local Open Space corridor, constraining a full perimeter road around the school. At the appropriate time, the City will engage with the Department of Education to progress plans and staged development of the Sporting Precinct to maximise accessibility for school users and connection with Brand Road.

67. e) Findings of the Traffic Impact Assessment to satisfy Main Roads WA.

Response – The submission received from Main Roads WA raised several questions regarding the methodology and modelling data contained within the Traffic Impact Assessment. The City received clarification from the City's traffic consultants KCTT involved in this project, who have provided detailed responses to the MRWA comments.

- These responses are contained in the Schedule of submissions (see Attachment 9). The specific nature of modifications required to the TIA, if any, will be confirmed in liaison with MRWA and the City's traffic consultant. These comments and any required modifications are not considered to materially affect the LSP and the associated infrastructure requirements.
- 69. f) Updating the Bushfire Management Plan (BMP) to clarify vegetation classification and hazard levels, achievable Bushfire Attack Level (BAL) ratings and perimeter roads.

Response - Vegetation classifications, hazard levels, BAL ratings will be addressed in future BMPs for staged development. The Bushfire Management Plan has excluded Environment Conservation Area 11 (adjacent to proposed TOD Connector) as a bushfire hazard using the AS3959 exclusion clause 2.2.3.2 (b) which is "single areas of vegetation less than 1 ha in area and not within 100 m of other areas being classified vegetation".

- 70. Future residential lots must achieve a rating of BAL-29 or lower, with Asset Protection Zones unlikely for individual medium to high density lots. The LSP shows local streets separating the Bush Forever sites from future residential land, which will contribute to appropriate separation to bushfire prone vegetation. Fire Service Access Roads and Emergency Access Ways are acceptable development outcomes.
- 71. g) Acknowledgement of biodiversity assets and strategic outcomes, the need for State approvals and land purchase, need for Commonwealth consultation, and clarification of bushfire control versus protection of environment conservation.

Response - Environmental Conservation Area 11, located adjacent to the proposed TOD Connector, will be protected for the purpose of conservation pursuant to the *Environmental Protection Act 1986*, with clearing exemptions under the *Environmental Protection (Clearing of Native Vegetation) Regulations 2004* not applicable. As stated above, the Bushfire Management Plan has excluded this area as a bushfire hazard using the AS3959 exclusion clause 2.2.3.2.

72. Recommended Modifications

As a result of some issues raised by submitters, further technical consideration and review, a series of additional modifications are recommended (see Attachment 10 for the full Schedule of Recommended Modifications and associated justification).

- 73. A summary of the key modifications proposed is provided as follows:
 - a) Modify Table 1 in the Executive Summary to correct the total area for Residential land use, from 47.4893 hectares to 61.4922 hectares, a to be consistent with Plan 2: Development Plan.
 - b) In Volume 1, modify Table 3 Conditions of Subdivision and Development, Item No. 5 'Other Noise Sources' by adding a new requirement:
 - "5.2 An acoustic assessment and management plan are to be undertaken and implemented to the satisfaction of the local government at the subdivision and/or development stage to investigate and respond to noise impacts for lots in proximity to Sultana Road West."
 - c) In Volume 1, modify Table 3 'Conditions of Subdivision and Development', Item No. 21 Light Industrial Interface Management by rewording 21.1 to:
 - "At the subdivision and/or development stage, the residential interface with the Forrestfield / High Wycombe Light Industrial Area on the western side of Sultana Road West will be subject to the outcomes of the noise assessment and management plan, and implementation via a range of treatments including but not limited to acoustic wall, a landscape buffer strip, local road and/or built form outcomes such as lot orientation, front fences and setbacks."
 - d) In Volume 1, correct numbering of cells where necessary from 'Cell 08' to 'Cell 8', to match Development Plan (Plan 2).
 - e) Add a symbol and annotation for 'Proposed Roundabouts' for intersections of Milner Road with both Raven Street extension and Stewart Road, to both the LSP and Development Plan maps, as currently annotated on the TOD Activity Centre Structure Plan Map.
 - f) Modify Cells 6 and 7, with Cell 6 east of the bridle trail and bounded by Stewart Road, Brae Road and Town Square; with Cell 7 west of the bridle trail and bounded by Stewart Road, Milner Road, LSP boundary and Local Open Space.
 - g) Remove the local street north of Stewart Road dividing Cell 5 along bridle path. All other local streets are along cell boundaries or division between POS for Bushfire purposes.
 - h) Modify the Hierarchy Plan in the KCTT Traffic Impact Assessment to show Smokebush Place as an Access Street or Access Street variation instead of a Laneway.
 - i) Update titles of all figures extracted from the TIA from 'Forrestfield North' to 'High Wycombe South'.

- j) Add the Road Cross Section Raven Street included in the KCTT TIA to the LSP Report.
- k) Corrections/modifications to the KCTT Traffic Impact Assessment to address Main Roads Western Australia comments.

FINANCIAL CONSIDERATIONS

- 74. Costs associated with the preparation of the LSP Amendment documents and public advertising were met through the Development Services annual budget.
- 75. Infrastructure upgrades required to support development of the LSP project area is currently being considered through the preparation of a DCP, with the consideration of costs being apportioned according to the need generated by development within the Residential and TOD Precincts.
- 76. The financial implication for remediation works of the Brand Road landfill site will need to be considered once detailed site investigations have been completed.

SUSTAINABILITY

77. <u>Social</u>

The LSP will facilitate the provision of a greater diversity of lot sizes and housing typologies, which in turn will provide greater housing choice, affordability, and a potential broader demographic for the City.

78. Economic

The LSP represents a very significant development within the City of Kalamunda and will therefore generate more jobs within the building and construction industry for many years.

79. <u>Environmental</u>

The LSP area includes a significant number of environmental features including an approved ecological link, cockatoo habitat, quenda habitat, significant vegetation typologies (Threatened Ecological Species (TEC)) and a watercourse (Poison Gully). Accordingly, City staff have commenced discussion with DevelopmentWA to consider opportunities for future environmental accreditation. The accreditation would recognise the significant environmental conservation within the LSP and the vision for tree lined streetscapes and sustainable development outcomes.

RISK MANAGEMENT

80. **Risk**: Council and/or the WAPC does not support the recommended modifications or make further modifications to the LSP that impact development outcomes.

Consequence	Likelihood	Rating	
Moderate	Possible	Medium	
Action/Ctrategy			

Action/Strategy

Ensure any modifications are appropriately justified and communicated directly with landowners.

81. **Risk**: Council and/or the WAPC reconsider the land use classification in Cell 8 along Sultana Road West in response to the interface issues raised by submitters.

Consequence	Likelihood	Rating
Significant	Unlikely	Medium

Action/Strategy

Ensure Council and the WAPC are aware that the LSP Amendment is proposing a modest change to the residential density ranges in new Cell 8; that any significant change of land use would be beyond the scope of this LSP amendment and would require separate and justified consideration; and that the interface concerns will be appropriately addressed through technical analysis and built form outcomes.

82. **Risk**: Finalisation of LSP Amendment causes delay to preparation and completion of the DCP.

Consequence	Likelihood	Rating	
Significant	Unlikely	Medium	

Action/Strategy

Ensure any additional modifications to the LSP Amendment following advertising are considered when finalising the DCP and ensure that both are progressed according to statutory requirements.

CONCLUSION

83. The proposed LSP Amendment is required to appropriately integrate planning between the TOD and Residential Precincts, and further progress the planning framework for subdivision and development in the High Wycombe South project area.

- 84. Public advertising has resulted in receipt of nineteen (19) written submissions, with objections, comments and alternative proposals put forward by affected landowners; plus, comments and queries from government agencies and key stakeholders. Whilst most of the landowner objections are generally beyond the scope of the LSP Amendment, a series of additional modifications to the LSP are recommended.
- 85. It is recommended that the Council note the submissions received and staff responses in the Schedule of Submissions and endorses the LSP Amendment and Schedule of Recommended Modifications, for forwarding to the DPLH for determination by the WAPC.

Voting Requirements: Simple Majority

RECOMMENDATION

That Council:

- 1. NOTE the submissions received during advertising of the High Wycombe South Residential Precinct Local Structure Plan Amendment and the responses contained in the Schedule of Submissions (Attachment 9), and submitter details (Confidential Attachment 1).
- 2. ENDORSE the recommendation to approve the High Wycombe South Residential Precinct Local Structure Plan Amendment (Attachment 4), subject to the Schedule of Recommended Modifications (Attachment 10).
- 3. AUTHORISE the Chief Executive Officer to forward the High Wycombe South Residential Precinct Local Structure Plan Amendment, associated Schedule of Submissions and Schedule of Recommended Modifications to the Department of Planning, Lands and Heritage for determination by the Western Australian Planning Commission pursuant to Schedule 2, Part 4, Clause 22 of the Planning and Development (Local Planning Schemes) Regulations 2015.

10.1.2. Kalamunda Activity Centre Plan - Proposed Local Planning Scheme Amendment No. 106 and Draft Local Planning Policy 30 Built Form Design Guidelines

Declaration of financial / conflict of interests to be recorded prior to dealing with each item.

Previous OCM 112/2019; OCM 31/2020; OCM 228/2020; OCM

Items 111/2021

Directorate Development Services
Business Unit Strategic Planning
File Reference PG-LPS-003/106
Applicant City of Kalamunda

Owner Various

Attachments 1. Amendment 106 Document and Report [10.1.2.1 -

52 pages]

2. Local Planning Policy 30 - Built Form Design

Guidelines [10.1.2.2 - 52 pages]

3. Submissions Table [**10.1.2.3** - 5 pages]

Confidential Attachments

1. Submitter Details

Reason for Confidentiality: Local Government Act 1995 (WA) Section 5.23 (2) (b) - "the personal affairs of any person."

TYPE OF REPORT

Advocacy When Council is advocating on behalf of the community to

another level of government/body/agency

Executive When Council is undertaking its substantive role of direction

setting and oversight (eg accepting tenders, adopting plans

and budgets

Information For Council to note

Legislative Includes adopting Local Laws, Town Planning Schemes and

Policies. When Council determines a matter that directly impacts a person's rights and interests where the principles of

natural justice apply. Examples include town planning applications, building licences, other permits or licences issued under other Legislation or matters that could be subject to appeal to the State Administrative Tribunal

STRATEGIC PLANNING ALIGNMENT

Kalamunda Advancing Strategic Community Plan to 2037

Priority 3: Kalamunda Develops

Objective 3.1 - To plan for sustainable population growth.

Strategy 3.1.1 - Plan for diverse and sustainable activity centres, housing, community facilities and industrial development to meet future growth, changing social, economic and environmental needs.

Priority 3: Kalamunda Develops

Objective 3.3 - To develop and enhance the City's economy.

Strategy 3.3.3 - Plan for strong activity centres and employment areas to meet the future needs of the community, industry, and commerce.

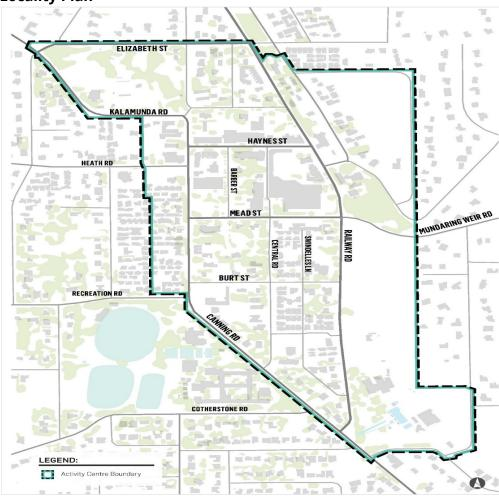
EXECUTIVE SUMMARY

- 1. The purpose of this report is for the Council to consider:
 - a) Endorsing the recommendation to approve the Local Planning Scheme Amendment No.106 (Amendment 106), which proposes to rezone the Kalamunda District Centre as per the Kalamunda Activity Centre Plan (KACP), without modification.
 - b) Adopting Local Planning Policy 30 Kalamunda Activity Centre Plan Built Form Design Guidelines (BFDG)
 - c) Noting the submissions received regarding Amendment 106 and BFDG.
 - d) Modifying Part 1 of the KACP Report to reflect the Water Corporation's servicing constraints, requiring preparation of a shared cost agreement for those lots not currently serviced with sewer infrastructure in the north of the activity centre.
- 2. The purpose of Amendment 106 (Attachment 1) is to align the City of Kalamunda's (the City) LPS 3 with recommendations of the draft KACP, which was adopted by the Council at its Ordinary Council Meeting (OCM) held on 24 March 2020 and is currently with the Western Australian Planning Commission (WAPC) for approval.
- 3. LPP 30 (Attachment 2) establishes the KACP BFDG within the local planning framework, enabling the City to have due regard to design guidance and the outcome-based assessment process for development proposals in the Kalamunda town centre.

BACKGROUND

- 4. The draft KACP was adopted by Council on 24 March 2020. The documents were subsequently referred to the WAPC for final approval. Amendment 106 is required to bring the LPS 3 into alignment with the recommended land use classification, density code, development and subdivision requirements adopted in the KACP.
- 5. The BFDG were adopted as Appendix A of the KACP. The BFDG are proposed to be adopted as LPP 30 to provide a user-friendly standalone source of information and guidance in the assessment of development proposals in the town centre.
- 6. At the 24 November 2020 Ordinary Council Meeting, Council resolved to adopt Amendment 106 and the BFDG for public advertising.
- 7. Both Amendment 106 and LPP30 were advertised for a period of 74 days, closing on Tuesday, 25 January 2022.

8. **Locality Plan**



- 9. The KACP area is currently divided into a number of zones and reserves under LPS 3 with additional provisions relating to the Kalamunda Town Centre Design Special Control Area, additional uses, special uses and restricted uses. The following outlines the proposed amendments to LPS 3 to ensure its construction appropriately reflects the intent of the draft KACP, and that the KACP is implementable once approved by the WAPC.
- 10. Following Council's resolution OCM 228/2020 at is Ordinary Council Meeting held on 24 November 2020, the WAPC and Environmental Protection Authority (EPA) were notified of the decision to adopt Amendment 106 for the purpose of advertising.
- 11. The WAPC's comments included administrative amendments that seek to renumber additional uses, restricted uses and special uses respectively after the preceding additions and deletions. Renumbering these uses would not be a necessary change to LPS 3 to facilitate Amendment 106 and therefore the WAPC has required the deletion of these points from the Amendment 106 document.
- 12. The specific amendments required by WAPC included:
 - a) Deletion of points 9(n), 10(d) and 11(f); and
 - b) Changing the wording of resolution 9(m) to read as follows:

"Applying Additional Use No. 59 of 'Motor Vehicle, Boat or Caravan Sales' and 'Motor Vehicle Repairs to Lot 15 (12) Burt Street, Kalamunda."

- The EPA required modifications to the extent of the Centre zone on Lot 608 (6) Dixon Road, Kalamunda, to retain the current spatial area of Local Open Space and recognising the environmental values and Aboriginal Heritage on the site.
- 14. The WAPC and EPA modifications were adopted by the Council at its Ordinary Meeting in June 2021.
- 15. Amendment 106 and BFDG were subsequently advertised from 12 November 2021 to 24 January 2022.

DETAILS AND ANALYSIS

16. Zoning

Under Amendment 106, the proposed rezoning of the KACP area to 'Centre' and with a sub-category of 'Centre C1 - Kalamunda' for the core of the town centre is based on the following rationale:

- a) The 'Centre' zone is consistent with the model provisions of the *Planning and Development (Local Planning Schemes) Regulations 2015* (Regulations).
- b) The 'Centre' zone objectives (consistent with the model provisions of the Regulations) are clear in their intent for future detailed planning to be undertaken in accordance with the KACP.
- c) The 'Centre' zone allows for the density and built form provisions to be guided by the KACP and the BFDG which will be adopted as a local planning policy.
- d) The land use permissibility for the 'Centre C1 Kalamunda' core as identified on the KACP Map is guided by the current land use permissibility in Table 1 with the remaining land uses to accord with existing zones (i.e. Mixed Use zone, Residential zone).
- 17. The objectives of the new Centre zone are proposed as follows:
 - a) To designate land for future development as a town centre or activity centre.
 - b) To provide a basis for future detailed planning in accordance with the structure planning provisions of this Scheme or the Activity Centres State Planning Policy.
- 18. This approach is considered the simplest and most closely aligned with contemporary local planning schemes and activity centre planning in Western Australia.
- 19. Part of the rezoning includes Lot 3691 (No. 9) Headingly Road, Kalamunda (Crown Reserve R41268) which is proposed to be rezoned from 'Residential R5' to 'Local Open Space'. This reflects the current use of the land being for a war memorial contiguous to other lots identified as Local Open Space which, collectively, comprise Stirk Park.
- 20. Land Use Permissibility

 Amendment 106 will introduce a new zone 'Centre' zone with a 'C1 –

 Kalamunda' subcategory for the core of the activity centre.
- 21. The proposed land use permissibility for 'Centre C1 Kalamunda' in Table 1 Zoning Table of LSP 3 relates to the land identified as 'C1 Kalamunda' on LPS 3 Zoning Map and 'Centre' on the KACP Map.

22. All other areas outside of the C1 – Kalamunda designation will be in accordance with the equivalent zone in LPS 3 as identified on the KACP Map as identified in the following table:

Activity Centre Plan Map Land Use Category	Equivalent Zone / Reserve in accordance with LPS 3
Centre	Centre (C1) Zone
Residential	Residential Zone
Mixed Use	Mixed Use Zone
Public Purpose	Public Purpose Reserve
Local Open Space	Local Open Space Reserve

- 23. This approach is consistent with contemporary planning practice which relies on existing zones and land use permissibility (where possible) rather than creating bespoke zones and land use permissibility that is inconsistent with the Regulations.
- 24. Removal of Special Control Area
 Amendment 106 will result in the removal of the Special Control Area
 'Kalamunda Town Centre Design Control Area' under Sections 1.1(c) and
 6.3 of LPS 3. The Special Control Area provisions are no longer required to implement the Kalamunda Town Centre Planning and Urban Design
 Guidelines (2011).
- 25. The KACP and associated Built Form Design Guidelines (to be adopted as a LPP 30) will supersede the existing Kalamunda Town Centre Planning and Urban Design Guidelines (2011), hence making the Special Control Area provisions redundant. Further discussion is provided below under Built Form Design Guidelines LPP 30.
- 26. Modifications to Additional Uses, Restricted Uses and Special Uses

There are a number of additional uses, restricted uses and special uses that have been adopted to respond to ad-hoc development proposals within the town centre that were not initially contemplated by LPS 3.

- 27. With the review of zoning, land use permissibility and the preparation of the KACP, a number of these land use provisions will be superseded by the proposed Centre C1 rezoning and associated land use permissibility. It is noted that all the modifications listed and justified below result in greater consistency and flexibility for the lots subject to the existing Additional, Restricted and Special Uses being modified.
- 28. The following Additional Uses are proposed to be deleted:
 - a) Additional Use No. A 5 (Restaurant) relating to Lot 58 (35) Canning Road, Kalamunda
 - Additional Use No. A 6 (Arts and Crafts Centre including teaching, production, display and sales) relating to Lot 1 (55) Railway Road, Kalamunda
 - c) Additional Use No. A 14 (Offices) relating to Lot 3 (7) Mead Street, Kalamunda
 - d) Additional Use No. A 46 (Office) relating to Lot 16 (8) Stirk Street, Kalamunda
 - e) Additional Use No. A 49 (Art Gallery) relating to Lot 800 (1) School Street, Kalamunda
- 29. All the above uses can be contemplated by the respective zoning and land use permissibility encompassed within Amendment 106. For example, the Additional uses A14 and A46 provides for an Office land use and A49 provides for an Art Gallery, which will all be 'P' Permitted in the Centre C1 zone.
- 30. New additional uses are proposed to allow 'Motor Vehicle, Boat or Caravan Sales' and 'Motor Vehicle Repairs' relating to Lot 15 (12) Burt Street, Kalamunda. This will facilitate the continued use of Kalamunda Toyota for vehicle sales and services while enabling other uses to be considered in accordance with the Mixed Use zone under the KACP.
- 31. Amendment 106 will result in the deletion of Restricted Use RU 1(Car Park and open air display and weekend market) relating to Lots 10 and 11 (1 and 3) Stirk Street, Kalamunda. There is an opportunity to allow a broad range of land uses and remove the current restrictions to promote future redevelopment opportunities provided by the respective zoning and land use permissibility.
- 32. The following Special Uses are proposed to be deleted:
 - a) Special Use 12 (SU 12) 'Vehicle Sales / Services' as it relates to Lot 15
 (12) Burt Street, Kalamunda. It is proposed that Additional Uses will be inserted to facilitate existing uses occurring on this lot associated with Kalamunda Toyota.

- b) Special Use 14 (SU 14) 'Car Park' as it relates to Canning Lot 29 (14) Canning Road, and Lot 3 (5) Heath Road, Kalamunda.
- There is an opportunity to allow a broad range of land uses and remove the current Special Use provisions to promote future redevelopment opportunities provided by the respective zoning and land use permissibility. The existing uses can continue to operate under the existing valid planning approvals. SU 14 is a 'P' Permitted use in the Centre C1 zone, and in the case of SU 12 it is proposed that additional uses will be added to provide for the ongoing vehicle sales and services use associated with Kalamunda Toyota. The removal of the Special Use provisions will align the zoning and land use permissibility with the KACP vision and land use intent.

34. Complex Local Planning Scheme Amendment Process

Under the provisions of the Planning and Development (Local Planning Schemes) Regulations 2015 Amendment 106 is considered a 'Complex' amendment given the following considerations:

- a) The Amendment is not specifically addressed as a strategy or action in the City of Kalamunda Local Planning Strategy for the Scheme that has been endorsed by the WAPC;
- b) The amendment relates to an Activity Centre Plan that is currently being considered for approval by the WAPC; and
- c) The amendment relates to development that is of a scale, or will have an impact, that is significant, relative to development in the locality.
- 35. The classification of the amendment as 'Complex', as opposed to 'Standard' or 'Basic', was determined in liaison with preliminary discussions with the Department of Planning, Lands and Heritage and having regard to the significant public interest surrounding the KACP. The key difference between a Complex amendment and a Standard amendment is that there is additional advertising duration, 60 days in lieu of 42 days, respectively.
- 36. Built Form Design Guidelines LPP 30

The design guidance outlined in the BFDG introduces a performancebased assessment process for developments, where each development is assessed on its merits.

- 37. Importantly, development within the KACP area will be required to be considered by the City's Design Review Panel, which will, amongst other things, make recommendations based on the principles included in the BFDG taking into consideration the character of the surrounding landscape and buildings.
- 38. The Design WA suite of documents was designed to replace the R-Codes and includes SPP 7 Design of the Built Environment, and SPP 7.3 Residential Design Codes Volume 2 Apartments which applies to residential apartments (multiple dwellings) in areas coded R40 and above in mixed use development or activity centres. The design principles included in Design WA have been used as the performance-based assessment tool for new development in the town centre. The following key design considerations form the structure of the KACP and associated BFDG:
 - a) Site Planning and building massing addressing frontage requirements, plot ratio, building height, ground floor requirements, corner buildings, transitions between differing standards, and topography considerations;
 - b) Building character considers architectural character, compatibility with surrounding buildings, prominent site locations, and the envisaged town square;
 - c) Access, Parking and Services;
 - d) Landscaping; and
 - e) Other considerations solar, accessibility, heritage, privacy, security and development incentives.

APPLICABLE LAW

- 39. The Planning and Development Act 2005 (PD Act) states that a local government may amend a local planning scheme with reference to any land within its district, by an amendment as per section 75(a).
- 40. Amendment 106 was referred to the EPA for consideration as per Section 48A of the *Environmental Protection Act 1986*. Amendment 106 was considered and no advice has been received.
- 41. The Planning and Development (Local Planning Schemes) Regulation 2015 Part 5, Div.2, r.41(3) outlines the process for adopting a Complex amendment to a local planning scheme, which is briefly outlined as follows:
 - a) After a period of public advertising for a minimum 60 days the local government must pass a resolution to:
 - i. Support the amendment without modification; or

- ii. Support the amendment with proposed modifications to address issues raised in the submissions; or
- iii. Not support the amendment.
- 42. Part 5, Div.2, r.45 states that the WAPC must consider the documents and provide a recommendation to the Minister within 90 days of receiving the City's resolution and supporting documents.

APPLICABLE POLICY

- 43. **State Planning Policy 4.2 Activity Centres for Perth and Peel**The purpose of the draft KACP and Amendment 106 is to facilitate the development of a district activity centre in Kalamunda, as contemplated and planned for in a variety of state and local planning instruments, namely State Planning Policy 4.2 Activity Centres for Perth and Peel (SPP 4.2).
- 44. **State Planning Policy 7.0: Design of the Built Environment (SPP 7.0)**This policy elevates the importance of design quality across the whole built environment. It includes 10 principles for good design and establishes the framework for integrating design review as a part of the evaluation process. The KACP uses principles from SPP 7.0 through the Built Form Design Guidelines.
- 45. State Planning Policy 7.3: Residential Design Codes Volume 2 Apartments (SPP 7.3)

 SPP 7.3 focuses on improved design outcomes for apartments (multiple dwellings). Content from SPP 7.3 has been used as the performance-based assessment tool for new development in the town centre.
- 46. **State Planning Policy 3.7: Planning and Bushfire Prone Areas (SPP 3.7)**The entire suburb of Kalamunda is identified as bushfire prone according to the Department of Fire and Emergency Services mapping. Development and subdivision will need to comply with the requirements of SPP 3.7, which may involve the preparation of a Bushfire Attack Level assessment and Bushfire Management Plan.

STAKEHOLDER ENGAGEMENT

- 47. At the 24 November 2020 Ordinary Council Meeting, Council resolved to initiate advertising of Amendment 106 and the BFDG.
- 48. The City advertised Amendment 106 and the BFDG in accordance with the requirements of the *Planning and Development (Local Planning Schemes)*Regulations 2015.

- 49. This involved a notice in the local newspaper, hard copies being made available at the Administration Buildings, letters to affected landowners and occupiers, as well as notice on the City's website.
- 50. Outcomes from Public Advertising
 At the conclusion of advertising, seven written submissions (including four from State Government agencies) (refer Attachment 3 Submission Table) were received.
- 51. From the seven submissions received, two indicated no objection, two raised objections and three comments did not indicate either objection or non-objection regarding Amendment 106 and the BFDG.
- 52. Of the submissions received objecting to the proposal, the key reasons for objection include, but are not limited to:
 - a) The implementation of the development will result in increased noise generation.
 - b) Loss of character.
 - c) Validity of Activity Centre Plan in wake of Covid impacts on local expenditure and demand for retail/shop floor space.
 - d) Contribution towards climate change through increased urbanisation of the Town Centre and the heat-island effect.
- 53. The following summarised comments and recommendations for improvement were provided in the submissions:
 - a) More pedestrian crossings
 - b) Reduce speed limits in town centre
- Four written submissions were received from State Government agencies including; the Department of Communities, Department of Fire and Emergency Services, Department of Education and Water Corporation. All submissions, apart from the Water Corporation, did not raise any significant concerns.
- The Water Corporation advised that lots to the north of the town centre, not currently serviced by the sewerage network, require a future pump station and associated infrastructure to be established in order to facilitate future development envisaged by the KACP. Costs for works are proposed to be funded by the customer until such time as the project is scheduled on Water Corporations Capital Works Program.
- The Water Corporation also advised that the majority of the water reticulation network is suited for lower density areas, suggesting the current infrastructure will not be sufficient for high density development that require fire services. Assessment of the infrastructure capacity will be

assessed by Water Corporation on a case-by-case basis, as demand is generated on the water network, at the development application phase. Any upgrades identified by the Water Corporation will be required to be customer funded and delivered.

- 57. The comments raised by the Water Corporation do not materially affect the proposed rezoning, rather the method in how the KACP will be implemented.
- In response to the Water Corporations submission, it is suggested that Amendment 106 proceed as advertised, whilst changes be made to Part 1 Implementation Report of the Kalamunda Activity Centre Plan, updating Section 1.5 Development Requirements for the Activity Centre relating to the provision of water and wastewater services, where applicable.

FINANCIAL CONSIDERATIONS

59. Costs associated with the preparation of Amendment 106 and LPP 30 documentation, and any subsequent modifications required, have been met through the Development Services annual budget.

SUSTAINABILITY

60. **Social Implications**

Amendment 106 and LPP 30 will assist with delivery of the draft KACP which is designed to improve the public and private realm over a number of years and bring vitality to the Kalamunda town centre.

61. **Economic Implications**

By ensuring statutory framework aligns with the draft KACP landowners will have more certainty around land uses which can be considered and how applications for subdivision and development will be assessed and determined in the Kalamunda town centre.

62. **Environmental Implications**

Environmental considerations have been addressed through the preparation of the draft KACP and considered by the Council previously.

RISK MANAGEMENT

63. **Risk**: Amendment 106 and LPP 30 is not adopted and there is inconsistency with the planning zones between the LPS3 and the draft KACP.

Consequence	Likelihood	Rating
Moderate	Possible	Medium
Action (Chapter)		

Action/Strategy

Progress Amendment 106 and LPP 30 in liaison with the Department of Planning, Lands and Heritage to ensure the KACP is implementable once approved.

64. **Risk:** Water servicing infrastructure is insufficient to cater for the development envisaged by the KACP.

Consequence	Likelihood	Rating
Moderate	Unlikely	Medium
A ation /Chuntaen		

Action/Strategy

- 1. Ensure appropriate servicing provisions are included as part of the finalisation of the KACP.
- 2. At the development application phase, ensure appropriate water servicing solutions are provided to address matters concerning waste-water connections and water provision.

CONCLUSION

- 65. In summary, Amendment 106 seeks to introduce a new Centre zone and objectives, rezone the area affected by the draft KACP to the Centre zone, delete the redundant Special Control Area provisions relating to the Kalamunda Town Centre Design Control area, and rationalise the existing Additional Uses, Special Uses and Restricted Uses contained within the amendment area.
- 66. It is important to note that Amendment 106 will not restrict land use permissibility, but rather it will result in greater permissibility and flexibility for landowners.
- 67. Amendment 106 and BFDG will ensure that there is a robust planning framework in place to deliver on the vision of the KACP over the next 10 years.
- 68. Having regard to the above, it is recommended that Council supports

 Amendment No. 106 without modifications and adopt Local Planning

 Policy 30 Kalamunda Activity Centre Plan Built Form Design Guidelines.

Voting Requirements: Simple Majority

RECOMMENDATION

That Council:

- 1. CONSIDER proposed Local Planning Scheme Amendment 106 to Local Planning Scheme No.3 as a complex amendment pursuant to clause 35 (2) of the *Planning and Development (Local Planning Schemes) Regulations 2015*, for the following reasons:
 - a) The Amendment is not specifically addressed as a strategy or action in the City of Kalamunda Local Planning Strategy for the Scheme that has been endorsed by the WAPC;
 - b) The amendment relates to an Activity Centre Plan that is currently being considered for approval by the WAPC; and
 - c) The amendment relates to development that is of a scale, or will have an impact, that is significant relative to development in the locality.
- 2. SUPPORT proposed Scheme Amendment No.106 to Local Planning Scheme No.3 pursuant to Regulation 41(3)(a), of the *Planning and Development (Local Planning Schemes) Regulations 2015.*
- 3. FORWARD to the Western Australian Planning Commission the summary of submissions and responses and all required Scheme amendment documentation pursuant to Regulation 44 of the *Planning and Development* (Local Planning Schemes) Regulations 2015.
- 4. ADOPT Local Planning Policy 30 Kalamunda Activity Centre Plan Built Form Design Guidelines pursuant to Schedule 2, Part 2, Clause 4(3)(b)(i) of the *Planning and Development (Local Planning Schemes) Regulations 2015*, .
- 5. REQUEST the Chief Executive Officer to submit a request that the Western Australian Planning Commission update Section 1.5 of Part 1 Implementation Report of the draft Kalamunda Activity Centre Plan requiring development proposals to address water and wastewater service provisions, in accordance with Water Corporations submission received during advertising of Amendment 106.

10.2. **Asset Services Reports**

10.2.1. Kalamunda Environmental and Sustainability Advisory **Committee - Recommendations for Consideration - March 2022**

Declaration of financial / conflict of interests to be recorded prior to dealing with each item.

Previous N/A

Items

Directorate **Asset Services Asset Services** Business Unit File Reference 3.009047 **Applicant** N/A Owner N/A

Attachments Environment in all Policies Review Mar 2022 1.

[**10.2.1.1** - 7 pages]

TYPE OF REPORT

When Council is advocating on behalf of the community to Advocacy

another level of government/body/agency

Executive When Council is undertaking its substantive role of direction

setting and oversight (e.g. accepting tenders, adopting plans

and budgets

Information For Council to note

Legislative Includes adopting Local Laws, Town Planning Schemes and

Policies. When Council determines a matter that directly

impacts a person's rights and interests where the principles of

natural justice apply. Examples include town planning applications, building licences, other permits or licences issued under other Legislation or matters that could be subject to appeal to the State Administrative Tribunal

STRATEGIC PLANNING ALIGNMENT

Kalamunda Advancing Strategic Community Plan to 2031

Priority 2: Kalamunda Clean and Green

Objective 2.1 - To protect and enhance the environmental values of the City.

Strategy 2.1.4 - Increasing and protecting local biodiversity and conservation, wherever possible, through integrating ecosystem and

biodiversity protection into planning processes including schemes policies and strategies.

Strategy 2.1.5 - Community engagement and education in environmental management.

Priority 2: Kalamunda Clean and Green

Objective 2.2 - To achieve environmental sustainability through effective natural resource management.

Strategy 2.2.2 -Work towards a Carbon Neutral Footprint of Cityoperated areas.

EXECUTIVE SUMMARY

- 1. The purpose of this report is to consider two recommendations from the March 2022 meeting of the Kalamunda Environmental and Sustainability Advisory Committee (KESAC).
- 2. One recommendation has financial implications for the City of Kalamunda (City) which has to be considered as part of any decision to adopt that recommendation.
- 3. It is recommended that the City note the outcomes of the review undertaken regarding Environment in all policies and that it becomes a member of the "Switch Your Thinking" collaboration at a cost of ~\$7,000pa.

BACKGROUND

- 4. KESAC was established after the October 2021 Council Elections as the successor to the Kalamunda Environmental Advisory Committee (KEAC) which had operated for some years. The growing importance of sustainability in the broader community drove this change in the Committee.
- 5. There was an outstanding action required of KEAC within the City's Local Environment Strategy 2019-2029 (LES) that "KEAC to provide council with a discussion paper regarding the application of 'environment in all policies' approach to policy development. KESAC have subsequently undertaken this task.
- 6. Consistent with KESAC's Terms of Reference, they have also made a recommendation to Council that the City joins the "Switch Your Thinking" collaboration to promote sustainable practices within the community.

DETAILS AND ANALYSIS

- 7. KESAC considered at their meeting of 17 March 2022, a discussion paper prepared by one of its members regarding the 'Environment in all Policies' review. This discussion paper is provided as Attachment 1 to this report.
- 8. The recommendations made by the author were discussed by KESAC and endorsed as recommendation that the City note and consider the report. The implications to the City of the recommendations are relatively minor and would improve the quality of future strategies undertaken by the City.
- 9. Switch Your Thinking is a collaboration between Local Governments in the Perth area. Their stated aims are:

"Switch your thinking is a local government initiative that inspires sustainable action in the community of Perth, Western Australia. To achieve our objective of reducing local greenhouse gas emissions, we partner with Perth Councils, local businesses and community groups, to help the people of Perth to live and work in a way that meets their needs without jeopardising the ability of future generations to meet their own needs.

We do this by facilitating community events, delivering iconic projects, negotiating discounts for residents on sustainable products and providing up to date and locally relevant information."

Their website https://www.switchyourthinking.com/ provides substantial information regarding the collaboration and benefits to the community.

- 10. Notably all Councils that bound the City to the north, south and west are members as well as Councils closer to the Perth CBD as well as all members of EMRC (except the City).
- 11. The benefits to the community of participation in this scheme in terms of achieving greater levels of sustainability and environmental awareness sit very well within the LES and would feature strongly in the draft Climate Change Action Plan being prepared.
- 12. It is viewed that the modest annual membership fee of ~\$7,000pa would have significant return in community education and community benefits that would be significantly cheaper than if the City undertook to implement all of the education and benefits by itself.

APPLICABLE LAW

13. Local Government Act 1995.

APPLICABLE POLICY

14. Service 5 Communication and Engagement.

STAKEHOLDER ENGAGEMENT

15. As this report and its recommendations are minor in nature, community consultation is not warranted.

FINANCIAL CONSIDERATIONS

16. If adopted, there would be necessity for funding of ~\$7,000pa within annual budgets. This will be achieved through a corresponding reduction in environmental education initiatives in the draft 2022/2023 operational budget.

SUSTAINABILITY

17. Switch Your Thinking is a beneficial scheme in promoting better environmental practices by the community which would be consistent with our LES.

RISK MANAGEMENT

18. **Risk**: That an opportunity is lost for the community to become more environmentally aware and being able to undertake steps forward which would feature in the City's draft Climate Change Action Plan in response to its Climate Change Declaration.

Consequence	Likelihood	Rating
Significant	Possible	Medium
Action (Chuckery)		

Action/Strategy

Council considers the overall benefits to the Community of joining Switch Your Thinking against the costs.

CONCLUSION

19. The recommendations from KESAC discussed in this report should be supported for the overall benefits that they provide.

Voting Requirements: Simple Majority

RECOMMENDATION

That Council:

- 1. NOTE the Environment in all Policies discussion paper provided as
 Attachment 1 to this report and that actions as necessary are undertaken
 for future reviews of existing strategies or new strategies as they are
 prepared; and
- 2. APPROVE that the City of Kalamunda become a member of the Switch Your Thinking collaboration, subject to funding being available as part of the 2022/23 Budget deliberations.

10.2.2. **Zig Zag Scenic Drive - Outcomes of Recent Trial**

Declaration of financial / conflict of interests to be recorded prior to dealing with each item.

Previous OCM 187/2012; OCM183/2013; OCM74/2014; OCM 90/2014; SCM 43/2020; OCM 211/2020 & Items

OCM 55/2021

Directorate **Asset Services Business Unit Asset Planning** File Reference ZG-01-GEN

Applicant N/A Owner N/A

Attachments Nil

TYPE OF REPORT

Advocacy When Council is advocating on behalf of the community to

another level of government/body/agency

When Council is undertaking its substantive role of direction Executive

setting and oversight (e.g. accepting tenders, adopting plans

and budgets

Information For Council to note

Legislative Includes adopting Local Laws, Town Planning Schemes and

Policies. When Council determines a matter that directly

impacts a person's rights and interests where the principles of

natural justice apply. Examples include town planning applications, building licences, other permits or licences issued under other Legislation or matters that could be subject to appeal to the State Administrative Tribunal

STRATEGIC PLANNING ALIGNMENT

Kalamunda Advancing Strategic Community Plan to 2031

Priority 1: Kalamunda Cares and Interacts

Objective 1.2 - To provide a safe and healthy environment for community to enjoy.

Strategy - 1.2.1 Facilitate a safe community environment.

Priority 3: Kalamunda Develops

Objective 3.2 - To connect community to key centres of activity, employment and quality amenities.

Strategy 3.2.1 - Ensure existing assets are maintained to meet community expectations.

Strategy 3.2.2 - Develop improvement plans for City assets such as parks, community facilities, playgrounds to meet the changing needs of the community.

Priority 3: Kalamunda Develops

Objective 3.4 - To be recognised as a preferred tourism destination. **Strategy 3.4.1** - Facilitate, support and promote, activities and places to visit.

EXECUTIVE SUMMARY

- 1. The purpose of this report is to consider the outcomes of the trial of closing Zig Zag Scenic Drive (ZZSD) to vehicles during nights and to adopt a preferred method of operation for public access to ZZSD.
- 2. This trial complements a previous trial of 24 hr / 7 day a week closure to vehicles and the previous standard operating condition of unrestricted access. Each option presented differing outcomes in key parameters regarding the use of ZZSD.
- 3. It is recommended that the City of Kalamunda (City) undertakes a permanent arrangement of closing ZZSD to vehicles (except to authorised vehicles).

BACKGROUND

- 4. Given the long history of concerns regarding anti-social behaviour of some people using ZZSD, many Council reports since 2012 have been presented. The last report presented to the 27 April 2021 OCM captures the issues succinctly and as such is the reference point for this report.
- 5. Council in considering this report determined (OCM 55/2021) that:
 - 1. MAINTAIN the current closure of Zig Zag Scenic Drive to unauthorised vehicles until 30 June 2021.
 - 2. ENDORSE a trial of opening Zig Zag Scenic Drive at 11am each day and closing it at 8:30pm each day until 30 June 2022.
 - 3. UNDERTAKE a community awareness campaign to advise the community, key stakeholders and Advisory Committees of this further trial.
 - 4. NOTE the inclusion of \$25,500 of additional operating costs within the draft 2021/22 Budget to undertake this trial.
 - 5. RECEIVE a report on the outcomes of this trial in May 2022 to allow a final decision on the status of Zig Zag Scenic Drive in regard to vehicles.

- 6. SEEK the support of the Department of Biodiversity, Conservation and Attractions (DBCA) in developing a concept plan for improved visitor parking and amenities, boardwalk and lookout within Gooseberry Hill National Park at the current location of the sealed carpark at the start of Zig Zag Scenic Drive.
- 7. ENDORSE development of a Zig Zag and Environs Master Plan upon further resolution of the status of Zig Zag Scenic Drive regarding vehicles access.
- 6. This report now addresses the matters raised in April 2021.

DETAILS AND ANALYSIS

- 7. The trial of night closure of ZZSD commenced 1 July 2021 and is currently still in force.
- 8. This trial, along with the previous trial of a 24/7 closure to vehicles and the previous condition of unrestricted 24/7 opening to vehicles now allows consideration of a permanent operating condition for ZZSD.
- 9. Litter kg of waste collected along ZZSD

November 2019	August 2020	July 2021 to March 2022
(road open 24/7)	(road closed 24/7)	(avg. during night closure)
507 kg	17 kg	85 kg

The scenario of permanently closing the road to vehicles has the best outcomes for litter reduction.

10. WAPOL

Advice received from WAPOL local management is that they have a preference for ZZSD to be closed to vehicles 24/7, however recognise that this may be unpopular and would compromise to a next preference of maintaining the night closure (subject to access arrangements).

11. Fire / Emergency Services

No preference as long as access arrangements are in place.

12. Anti-Social Behaviour

The City's Ranger Services and WAPOL both report that anti-social behaviour has significantly reduced compared to the times when the road was unrestricted. It is worth noting that the level of anti-social behaviour during the full closure and the night closure periods were similar (however the full closure had the best outcomes in this regard compared to the full opening) which confirms that this intensity of anti-social behaviour is mainly related to evenings.

13. Natural Environmental Impacts

Both DBCA and City Environmental staff confirm that the reduction in damage to the natural environment surrounding ZZSD dropped significantly during the full closure trial and was maintained during the night closure trial. However, vehicles are continuing to cut tracks into the National Park requiring actions by the City in placing rocks to close these off.

14. Feedback provided to City / Social Media

During the night closure trial, the City generally received very positive feedback with only a small number of complaints related to access at night. There were complaints received regarding 'hooning' activity during the early stages of the night closure trial however these have subsided as it is felt that these 'hooners' have moved elsewhere because ZZSD was closed at night.

15. Operational Cost Impacts - Description

The three scenarios of consideration (permanently open, permanently closed or night close to vehicles) each brings with it impacts upon the City's budgets. They include:

- a) Costs to manage the pick up and disposal of litter, waste bins and illegal dumping.
- b) Costs to manage graffiti and damage to infrastructure.
- c) Costs for Ranger patrols to help mitigate against anti-social behaviour.
- d) Road repairs and eventual road resurfacing requirements.

16. Night Closure – Additional Cost Impact

The scenario of a night closure to vehicles brings its own operational cost impact that is unique to that scenario. Each night the gates have to be closed and then re-opened in the morning. Ranger staff are not on duty at the closure time (8:30 pm) however undertake the opening at 11:00 am.

The City has engaged a contractor to undertake the closure each evening and patrol ZZSD to move on any vehicles. This costs approximately \$30,000 per annum. If a permanent night closure scenario was determined by Council, this would be an ongoing cost borne by ratepayers. Alternatively, an investment of \$100,000 may facilitate the installation of automated gates that would open and close at the selected times, however this does increase the risk that vehicles will park inside the National Park overnight due to lack of patrols to ensure all vehicles exit.

17. *Conclusion regarding Costs*

Scenario	City Cost Impacts
Open 24/7	Litter, dumping, graffiti and infrastructure repairs - \$100,000 pa
	Road maintenance - \$10,000 pa
	Road resurfacing required within next 5 years - \$300,000
	Likely further localised traffic calming to mitigate hooning - \$200,000
Night Closure	Litter, dumping, graffiti and infrastructure repairs - \$30,000 pa
	Road maintenance - \$10,000 pa
	Road resurfacing required within next 5 years - \$300,000
	Closing of gates each night - \$30,000 pa or \$100,000 capital cost
Close 24/7	Litter, dumping, graffiti and infrastructure repairs - \$3,000 pa
	Road maintenance - \$5,000 pa
	Road resurfacing required within no earlier than 10 years - \$300,000

18. Road Function

It also is worthy of consideration that this section of ZZSD is wholly within the Gooseberry Hill National Park which is under the care and control of the State Government through DBCA. There are NO rateable properties or residents directly fronting this section of ZZSD. It could be argued then that DBCA should have care and control of this part of ZZSD however overtures in this regard have not been well received.

19. *Advocacy*

Given the significance of the National Park and the tourism and other benefits that the local environment provides to all West Australians, it is appropriate that advocacy to the State Government is continued. The advocacy would be to implement appropriate tourist and leisure related improvements along ZZSD including (but not limited to) larger car parking facilities at the top with toilets, picnic, BBQ areas and lookout / nature trails and care and control of ZZSD.

20. *Conclusion*

Returning ZZSD to its previous status of permanent opening has unacceptable outcomes in terms of local resident amenity and financial burden on the City. Maintaining ZZSD as a Night Closure still requires ongoing financial costs which in the current environment of limited funding warrant careful consideration. Finally closing ZZSD permanently is the most financially sustainable outcome for the City however it is noted that the tourism and amenity issues will need to be considered.

21. Regulatory Implications

The City would be able to close ZZSD for a period of less than four weeks at any time. Prior to permanently closing ZZSD to unauthorised vehicles will necessitate the City to undertake actions in accordance with s3.50 of the Local Government Act (Act).

This includes giving public notice and considering submissions made to this notice. If submissions are made regarding the closure (which is almost certain), Council will need to consider these in a future report prior to finally implementing the permanent closure.

The Act provides that ZZSD can be physically closed, provided the public notice period and subsequent actions are undertaken as required under s3.50 of the Act.

22. Concept Plan for Improved Visitor Amenity

The April 2021 decision sought to seek the support of the Department of Biodiversity, Conservation and Attractions (DBCA) to develop a concept plan for improved visitor amenity in and around the car park at the start of ZZSD which is inside their National Park. The City has subsequently been advised that DBCA do not have capacity or resources to undertake this plan. It is recommended that the City continue advocacy through the local State MP to have this work funded.

23. Zig Zag and Environs Master Plan

The April 2021 decision endorsed the development of a Zig Zag and Environs Master Plan once the status of ZZSD was determined. With the funding constraints of the City it is recommended that this task be scoped and included for consideration in the draft 2023/2024 budget.

APPLICABLE LAW

24. s3.50 of the Local Government Act 1995.

APPLICABLE POLICY

25. Service 4 Asset Management.

STAKEHOLDER ENGAGEMENT

26. Given the extensive community feedback provided during the lead up to the April 2021 report and the nature of feedback received during the night closure trial, further consultation is not warranted for this report.

FINANCIAL CONSIDERATIONS

27. The report notes the financial impacts of each scenario.

SUSTAINABILITY

- 28. The night closure has shown a reduction in waste compared to full opening however is not as effective as permanent closure of ZZSD.
- 29. Environmental benefits of restricting vehicle access to ZZSD would be maximised if vehicles were permanently banned however the night closure has demonstrated improvements compared to unrestricted access.

RISK MANAGEMENT

30. **Risk**: Closing the road may result in reputational impact from visitors and tourists wanting to drive down ZZSD at all times.

Consequence	Likelihood	Rating
Moderate	Unlikely	Low
Action /Structure		

Action/Strategy

The City maintains clear and transparent communication of the cost and benefits of closing the road.

31. **Risk**: Opening the road will continue to negatively impact upon residents being impacted by anti-social behaviour and will impact the city in terms of ongoing costs and resourcing implications.

Consequence	Likelihood	Rating
Moderate	likely	Medium

Action/Strategy

The City maintains clear and transparent communication of the benefits associated with having the road open

32. **Risk**: Closing the road at night results in an ongoing cost to ratepayers to maintain, clean and control the area daily.

Consequence	Likelihood	Rating
Moderate	Likely	Medium

Action/Strategy

Explain the City's financial situation and the impact of additional operating cost into an already constrained budget without a commensurate rate increase.

CONCLUSION

33. Whilst the trial has been successful in terms of reduced complaints from residents and reduced anti-social behaviour whilst giving access to visitors during the day, this option comes at a cost. The cost still required rubbish removal, maintaining the verges as well as the cost for security to close the park each night. Whilst this role can be transformed by the use of electric bollards, there is still ongoing cost in repairing damaged bollards, monitoring the park.

- On balance the City has concluded given constraints on operating funds unless the cost of this initiative is funded through a commensurate rate increase the City cannot afford any additional new services impacting its Operational Surplus Ratio and the City's financial health. Hence it is felt that the permanent closure is the best outcome for ratepayers in the current circumstances.
- 35. In light of tight fiscal constraints, the City is facing it is most cost effective to close the Zig Zag permanently and return it to be a nature park for walkers, cyclists and nature lovers.

Voting Requirements: Simple Majority

RECOMMENDATION

That Council:

- 1. DETERMINE to close Zig Zag Scenic Drive permanently to unauthorised vehicles at all times.
- 2. AUTHORISE the notices and actions required under s3.50 of the *Local Government Act 1995* to be undertaken prior to the closure of Zig Zag Scenic Drive.
- 3. NOTE that the City of Kalamunda will continue to advocate for State Government commitment to implement improvements to visitor amenity at the top of Zig Zag Scenic Drive.
- 4. NOTE that preparation of a Zig Zag Scenic Drive and Environs Master Plan will be considered in future budgets when funding becomes available through State Government advocacy.

10.3. **Corporate Services Reports**

Public Art Masterplan - Adoption for the Purposes of Public 10.3.1. **Advertising**

Declaration of financial / conflict of interests to be recorded prior to dealing with each item.

Previous

Nil.

Items

Directorate **Corporate Services**

Business Unit Commercial and Cultural Services

File Reference 3.010173

City of Kalamunda **Applicant**

Owner N/A

Attachments

1. City of Kalamunda Public Art Masterplan [10.3.1.1 -33 pages]

2. City of Kalamunda Public Art Masterplan Engagement Report [10.3.1.2 - 85 pages]

TYPE OF REPORT

Advocacy When Council is advocating on behalf of the community to

another level of government/body/agency

Executive When Council is undertaking is substantive role of direction

setting and oversight (eg accepting tenders, adopting plans

and budgets

Information For Council to note

Legislative Includes adopting Local Laws, Town Planning Schemes and

Policies. When Council determines a matter that directly

impacts a person's rights and interests where the principles of

natural justice apply. Examples include town planning applications, building licences, other permits or licences issued under other Legislation or matters that could be subject to appeal to the State Administrative Tribunal

STRATEGIC PLANNING ALIGNMENT

Kalamunda Advancing Strategic Community Plan to 2031

Priority 1: Kalamunda Cares and Interacts

Objective 1.3 - To support the active participation of local communities. **Strategy 1.3.1** - Support local communities to connect, grow and shape the future of Kalamunda.

Strategy 1.3.2 - Encourage and promote the active participation in social and cultural events.

Priority 4: Kalamunda Leads

Objective 4.1 - To provide leadership through transparent governance. **Strategy 4.1.1** - Provide good governance.

EXECUTIVE SUMMARY

- 1. The purpose of this report is for Council to consider adoption of a draft City of Kalamunda (City) Public Art Masterplan (Masterplan) for public advertising.
- 2. The Masterplan has been prepared to guide the City and Developers in the delivery of public art. The Masterplan also identifies specific artwork opportunities and prioritises sites and projects with the City of Kalamunda.
- 3. It is recommended that Council adopt the draft City of Kalamunda Public Art Masterplan for the purposes of public advertising.

BACKGROUND

- 4. One of the key actions of the Creative Communities: An Arts Strategy, adopted by Council in 2019, is the development of a Public Art Masterplan for the City of Kalamunda.
- 5. In late 2019, Council called for submissions from suitably qualified consultants to prepare a Public Art Masterplan. Maggie Baxter, an established art consultant was engaged to prepare the Masterplan.

DETAILS AND ANALYSIS

- 6. The Masterplan defines the City's vision in relation to public art as well as key recommendations and locations.
- 7. The Masterplan recommends a thematic approach to Public Art as a direct result of community consultation (see Attachment 2 Engagement Report):

Natural Environment	Bushland, forest, geology, native flora,
	wildlife, parklands, walking trails and
	paths, care of natural resources

Noongar History and Culture	Waterways, the story of Kalamunda, Welcome to Country, Aboriginal astronomy
Early Settlers	Farming, horticulture, railways
The past, present and future of industry	(Industrial areas only)

- 8. The scale recommended within the Masterplan is a mix of large and iconic and smaller, discreet works that invite interaction and discovery.
- 9. There are a number of key recommendations as part of the Masterplan. Full details can be found in Attachment 1.
- 10. The Masterplan will be integral to the Kalamunda Activity Centre Plan and should be updated to represent amendments throughout the processes.
- 11. The Masterplan actively encourages Aboriginal Artists to apply for all publicly advertised commissions not only those referencing Noongar heritage and culture.

APPLICABLE LAW

12. Local Government Act 1995.

APPLICABLE POLICY

Local Planning Policy 26 – Public Art Contributions
 Service Policy 07 – Art Collection Acquisition and Management

STAKEHOLDER ENGAGEMENT

- 14. The development of the Masterplan has included key stakeholder engagement which is outlined in detail in the Engagement Report.
- 15. Subject to Council's resolution to proceed, the City will advertise the Masterplan in accordance with the Communication and Engagement Policy.
- 16. A communications and engagement strategy will be developed to assist with guiding the public advertising process in accordance with the Public Art Policy. Consultation will target the stakeholders with an interest in the Public Art and the Masterplan.

17. As part of the advertising process, the Kalamunda Arts Advisory
Committee will have a presentation and an opportunity to comment on the Masterplan.

FINANCIAL CONSIDERATIONS

- 18. Costs associated with the preparation and public advertising of the Masterplan are met through the annual Commercial and Cultural Service budget.
- 19. Some recommendations arising from the Masterplan may have financial implications; the details of which will be developed as part of Local Planning Policy 26 Public Art Contributions where appropriate or through the development of financial implementation plan/s and annual budget/s when preparing to complete the actions.

SUSTAINABILITY

Social Implications

20. The Masterplan will provide locally relevant artwork that is thematic and of a standard that can be shared globally.

Economic Implications

21. The Masterplan will provide opportunity for creative engagement through its commissioning and percent for art processes.

Environmental Implications

22. The Masterplan will improve the City's built environment, contribute to city-wide urban attractiveness and reinforce the unique qualities of the City of Kalamunda's natural environment.

RISK MANAGEMENT

23. **Risk**: By not having a Masterplan, the delivery of public art is uncoordinated.

Consequence	Likelihood	Rating
Moderate	Likely	Medium
Action/Strategy		

Action/Strategy

Adopt the draft Public Art Masterplan for the purpose of public advertising.

Risk : Public Art Masterplan is not adopted for advertising, thereby delaying the process of implementation whilst submissions are received.			
Consequence	Likelihood Rating		
Moderate	Possible	Medium	
Action/Strategy			
Adopt the draft Public Art Masterplan for the purpose of public			
advertising.			

CONCLUSION

20. The City engaged art consultant Maggie Baxter to develop a public art masterplan. The Masterplan will provide the City of Kalamunda with a thematic, contemporary approach to Public Art which will assist in developing a collection that can be proudly shared.

Voting Requirements: Simple Majority

RECOMMENDATION

That Council ADOPT the draft City of Kalamunda Public Art Masterplan (Attachment 1) for the purposes of public advertising in accordance with the City of Kalamunda Communication and Engagement Policy.

10.3.2. Proposed Permanent Road Closure: Portion of Courtney Place, Wattle Grove

Declaration of financial / conflict of interests to be recorded prior to dealing with each item.

Previous Nil

Items

Directorate Corporate Services

File Reference CR-16/GEN
Applicant ROE 72 Pty Ltd

Owner State of Western Australia

Attachments 1. Road Closure Plan - Courtney Place [10.3.2.1 - 1

page]

TYPE OF REPORT

Advocacy When Council is advocating on behalf of the community to

another level of government/body/agency

Executive When Council is undertaking its substantive role of direction

setting and oversight (eg accepting tenders, adopting plans

and budgets

Information For Council to note

Legislative Includes adopting Local Laws, Town Planning Schemes and

Policies. When Council determines a matter that directly

impacts a person's rights and interests where the principles of

natural justice apply. Examples include town planning applications, building licences, other permits or licences issued under other Legislation or matters that could be subject to appeal to the State Administrative Tribunal

STRATEGIC PLANNING ALIGNMENT

Kalamunda Advancing Strategic Community Plan to 2031

Priority 3: Kalamunda Develops

Objective 3.1 - To plan for sustainable population growth.

Strategy 3.1.1 - Plan for diverse and sustainable activity centres, housing, community facilities and industrial development to meet future growth, changing social, economic and environmental needs.

Priority 3: Kalamunda Develops

Objective 3.2 - To connect community to key centres of activity, employment and quality amenities.

Strategy 3.2.1 - Ensure existing assets are maintained to meet community expectations.

Strategy 3.2.2 - Develop improvement plans for City assets such as parks, community facilities, playgrounds to meet the changing needs of the community.

Strategy 3.2.3 - Provide and advocate for improved transport solutions and better connectivity through integrated transport planning.

EXECUTIVE SUMMARY

- 1. The purpose of this report is to consider an application received by the City of Kalamunda (City) from ROE 72 Pty Ltd (Applicant) to close a portion of the Courtney Place road reserve.
- 2. The road closure is required to facilitate a realignment of Courtney Place.

 The Applicant proposes that Courtney Place be realigned to enable a proposed subdivision.
- 3. It is recommended that Council support the proposed permanent road closure, subject to conditions.

BACKGROUND

- 4. The Applicant lodged an application with the City to permanently close a portion of the Courtney Place road reserve.
- 5. The portion of road reserve proposed to be closed (Road Closure Land) is depicted in Road Closure Plan 15/073/275 (Attachment 1).
- 6. The Applicant owns land adjoining the Road Closure Land.
- 7. The road closure is required to facilitate a realignment of Courtney Place.

 The Applicant proposes that Courtney Place be realigned to enable a proposed subdivision.
- 8. This application deals with permanently closing the portion of Courtney Place no longer required as road reserve. The new Courtney Place road reserve will be dedicated through a related subdivision (WAPC 161915).
- 9. The related subdivision is currently with the WAPC for determination.

DETAILS AND ANALYSIS

- 10. The proposal has been assessed from a planning, assets, environmental, community development and health perspective.
- 11. The City has no objection to the proposal, provided that the road closure and road dedication required to realign Courtney Place occur concurrently.
- The Applicant will be commencing work on Courtney Place as soon as the WAPC subdivision approval is issued. As part of the construction of the new road alignment, a part of the old Courtney Place will be removed. This may necessitate the closure of the old section of Courtney Place while the subdivision works are underway, with the closure lasting more than four weeks.
- In order to facilitate the Applicant's works, and as the closure will last for more than four weeks, a road closure of the old section of Courtney Place is required under section 3.50 of the *Local Government Act 1995* (LGA). Council is asked to approve the closure of the road, subject to the City following due process of public advertising and consideration of submissions as required under the LGA. This will be a temporary measure as ultimately once the new Courtney Place alignment is constructed and the subdivision is completed, the new road will be opened.

APPLICABLE LAW

- 14. Land Administration Act 1997 (WA) s. 58
- 15. *Local Government Act 1995* (WA) s. 3.50

APPLICABLE POLICY

16. Service 4: Asset Management

STAKEHOLDER ENGAGEMENT

Public Advertising

- 17. The proposal was advertised in the Echo Newspaper on Friday, 18 February 2022. Comments closed at 5pm on 28 March 2022.
- 18. The City received three submissions supporting the proposal (Confidential Attachments 1 3).

- 19. The three submissions received all support the proposal on the basis that the proposed realignment of Courtney Place will allow for the creation of more regular shaped lots with appropriate areas and dimensions, which will assist in achieving appropriate design outcomes for future industrial development in the Maddington Kenwick Strategic Employment Area Precinct 3A area.
- 20. The application is supported by all landowners with properties adjoining the Road Closure Land.

Service Authorities

- 21. The proposal was referred to the service authorities for comment.
- 22. ATCO Gas has no objection to the proposal.
- 23. NBN Co (NBN) did not object to the proposal. NBN confirmed that it has network contained within Telstra pit and pipe. NBN advised that:
 - a) Any agreement regarding modification of the network at this location would need to be with Telstra; and
 - b) NBN is covered with the existing agreement NBN has with Telstra and will be able to access the cable under this agreement.

If the relocation of Telstra pit and pipe is required then NBN will need to quote to relocate the NBN assets into the new Telstra network.

- 24. Telstra has no objection to the proposal, subject to the Applicant complying with Telstra's standard conditions. Telstra's plant records indicate that there are Telstra assets in the vicinity. In the event that Telstra's assets require relocation, the Applicant will need to engage Telstra's Asset Relocation team to obtain a quote to relocate the assets from the location in question. The relocation of the assets would be carried out at the Applicant's cost. All individuals have a legal "Duty of Care" that must be observed when working in the vicinity of Telstra's community plant. Telstra would also appreciate due confirmation when this proposed acquisition proceeds so as to update its Cadastre records.
- 25. Water Corporation did not object to the proposal. Water Corporation advised that there is a 150P reticulated water main within the proposed road closure. As water pipes are under constant pressure, they cannot reside in private properties. The main therefore has to be diverted to the new road reserve and these works will require:
 - a) approved water diversion design by consultants;
 - b) customer services must remain operational during diversion works;
 - c) reconnection of live retic main;
 - d) lift and remove existing redundant retic main;

- e) the relocation and reconnection of services to private property as per standards;
- f) transfer of existing retic main valving and apparatus as required; and
- g) property boundary changes to accommodate provision of service if applicable.

All services must be to Water Corporation's design standards.

26. The City has not received a response from Western Power. The Applicant has advised that to defer the consideration of this matter by Council until a response has been received will delay the construction timeframes for the project. It is proposed that the City consider this matter prior to the receipt of Western Power's response and that any support of the proposal be made conditional on all utility service providers confirming that they do not object to the proposal.

FINANCIAL CONSIDERATIONS

- 27. If a road closure proposal proceeds, the landowners receiving land are responsible for paying:
 - a) the purchase price for the Road Closure Land at the value determined by the Valuer-General's Office; and
 - b) all costs associated with the proposal.
- 28. The Applicant has agreed to be responsible for funding the purchase price of the Road Closure Land and all costs of the proposal.
- 29. The purchase price will be paid to the State of Western Australia, as the State owns the Road Closure Land.
- 30. The costs of the proposal include, but are not limited to, the costs of advertising, surveys, approvals, service relocations, easements, and document preparation and lodgement. These costs are determined by third parties. It is the responsibility of the Applicant to obtain quotes for these costs from the relevant third parties.

SUSTAINABILITY

There are no sustainability implications envisaged regarding the proposed road closure, as the site is constructed road and already a cleared site.

The sustainability of the wider project is being dealt with through the related subdivision and development applications.

RISK MANAGEMENT

32. **Risk**: The road closure proceeds, but the related subdivision which will result in the dedication of the new Courtney Place road reserve does not proceed.

Consequence	Likelihood	Rating
Significant	Unlikely	Medium

Action/Strategy

Ensure the proposal is conditional on the road closure and road dedication required to realign Courtney Place occurring concurrently.

If the road is trafficable, reopen the road as provided by the legislation. Arrange an Outstanding Works bond if required to ensure the construction and opening of the road can be completed if the developer defaults.

33. **Risk**: Western Power objects to the proposed road closure.

Consequence	Likelihood	Rating	
Moderate	Unlikely	Low	
A .: /C	•	-	

Action/Strategy

Ensure that any support of the proposal be made conditional on all utility service providers confirming that they do not object to the proposal.

CONCLUSION

- 34. The City has no objection to the proposal, provided that the road closure and road dedication required to realign Courtney Place occur concurrently.
- 35. The proposal will allow for the creation of more regular shaped lots, which is a positive planning outcome.
- 36. It is recommended that the City request the Minister for Lands to permanently close the Road Closure Land, subject to conditions.

Voting Requirements: Simple Majority

RECOMMENDATION

That Council:

- 1. REQUEST the Minister for Lands to permanently close that portion of the Courtney Place road reserve shown delineated and marked as "Proposed Courtney Place Road Closure" on Road Closure Plan 15/073/275 (Attachment 1), pursuant to section 58 of the Land Administration Act 1997 (WA), subject to the following conditions:
 - a) The Applicant must pay the purchase price for the portion of the Courtney Place road reserve proposed to be closed;
 - b) The Applicant must pay all costs of and incidental to the proposal, including but not limited to, the costs of advertising, surveys, approvals, service relocations, easements, and document preparation and lodgement;
 - c) The road closure and road dedication required to realign Courtney Place must occur concurrently; and
 - d) All utility service providers must confirm that they have no objection to the proposed road closure before it proceeds.
- 2. CONFIRM the City of Kalamunda has complied with section 58(3) of the *Land Administration Act 1997* (WA).
- 3. UNDERTAKE to comply with section 58(2) of the *Land Administration Act* 1997 (WA).
- 4. APPROVE the permanent closure of part of Courtney Place, Wattle Grove, when required, in order to facilitate subdivision works, subject to public notice and consideration of submissions as required under section 3.50 of the *Local Government Act 1995* (WA).

10.3.3. RFT 2203 Supply of Datacentre Services

Declaration of financial / conflict of interests to be recorded prior to dealing with each item.

Previous Items

Directorate Corporate Services
Business Unit Information Technology

File Reference

Applicant N/A Owner N/A

Attachments Nil

Confidential Attachment

Tender Evaluation Report

Reason for Confidentiality: Local Government Act 1995 (WA) Section 5.23 (2) (c) - "a contract entered into, or which may be entered into, by the local government and which relates to a matter to be discussed at the meeting."

TYPE OF REPORT

Advocacy When Council is advocating on behalf of the community to

another level of government/body/agency

Executive When Council is undertaking its substantive role of direction

setting and oversight (eg accepting tenders, adopting plans

and budgets

Information For Council to note

Legislative Includes adopting Local Laws, Town Planning Schemes and

Policies. When Council determines a matter that directly impacts a person's rights and interests where the principles of

natural justice apply. Examples include town planning applications, building licences, other permits or licences issued under other Legislation or matters that could be subject to appeal to the State Administrative Tribunal

STRATEGIC PLANNING ALIGNMENT

Kalamunda Advancing Strategic Community Plan to 2031

Priority 1: Kalamunda Cares and Interacts

Objective 1.1 - To be a community that advocates, facilities and provides quality lifestyles choices.

Strategy 1.1.1 - Facilitates the inclusion of the ageing population and people with disability to have access to information, facilities and services.

Strategy 1.1.2 - Empower, support and engage and with young people, families and our culturally diverse community.

Priority 1: Kalamunda Cares and Interacts

Objective 1.3 - To support the active participation of local communities.

Strategy 1.3.1 - Support local communities to connect, grow and shape the future of Kalamunda.

Priority 3: Kalamunda Develops

Objective 3.2 - To connect community to quality amenities.

Strategy 3.2.1 - Optimal management of all assets.

Priority 4: Kalamunda Leads

Objective 4.1 - To provide leadership through transparent governance.

Strategy 4.1.1 - Provide good governance.

Strategy 4.1.2 - Build an effective and efficient service based organisation.

Priority 4: Kalamunda Leads

Objective 4.2 - To proactively engage and partner for the benefit of community.

Strategy 4.2.1 - Actively engage with the community in innovative ways.

EXECUTIVE SUMMARY

- 1. The purpose of this report is to consider the award of a tender for the supply and implementation of Datacentre Services.
- 2. The City issued a Request for Tender seeking to engage a supplier for the supply and implementation of Datacentre Services (RFT 2023).
- 3. It is recommended Council accept the tender from Avantgarde Technologies ABN: 47 159 065 890. The total estimated value of this contract is \$1,173,120 over a 5 year contract period.

BACKGROUND

4. The tender for Datacentre Services seeks to use innovative solutions to enable a secure, mobile workforce, increase computer performance, enhance business continuity and disaster recovery options and reduce operating costs.

- 5. The current datacentre environment has delivered significant flexibility for the City during the COVID-19 pandemic. However, the technology is now 5 years old, and the City must move to newer technology to leverage better performing equipment.
- 6. Better performing equipment will provide the following advantages:
 - a) Increased business continuity options such as the ability to quickly migrate failed equipment from one server to another with minimal service interruptions.
 - b) The ability to test disaster recovery capability and capacity on a more frequent basis, importantly without disrupting the organisation.
 - c) Increased protection from ransomware corrupting backups.
 - d) Faster recovery times should an issue occur requiring the use of data backups.
 - e) Backup data will be encrypted and held in a second datacentre for use, should the main datacentre experience service issues.
 - f) Reduced operating costs for the City.
 - g) Transitioning to a new vendor will also provide the City with better systems assurance reports. This in turn provides us with greater server performance transparency.

DETAILS AND ANALYSIS

- 7. The City issued RFT 2023 seeking to engage a suitably experienced vendor to supply and implement Datacentre Services. Tenders closed on 03 March 2022, with two conforming tenders received by the closing date. A copy of the Tender evaluation report is provided as Confidential Attachment 1.
- 8. Tenders received by the closing date were from the following companies (in alphabetical order):
 - a) Avantgarde Technologies Pty Ltd
 - b) Integrated ICT Pty Ltd
- 9. An Evaluation Panel was convened of suitably qualified City Officers to assess the tenders received.
- 10. Tenders were assessed in a staged process, initially a check for compliance to matters set out in the tender invitation was undertaken. Compliant tenders were then assessed against qualitative criteria (again set out in the tender invitation). The Qualitative Criteria and weighting were determined as follows:

Qualitative Criteria	Weighting	
Relevant Experience	25%	
Key Personnel & Experience	20%	

Tenderer's Resources	20%
Demonstrated Understanding	20%
Information Security Controls	15%

- 11. Compliant tenders which met or exceeded the qualitative pass mark of 60% were then assessed for price.
- 12. The two compliant tenderers were ranked as follows regarding the Qualitative Criteria:

Tenderer	Score	Rank
Avantgarde Technologies Pty Ltd	64.5%	1
Integrated ICT Pty Ltd	62.0%	2

- 13. A price assessment was then undertaken for the two tenderers to determine the best value for money outcome for the City.
- 14. The Tender Evaluation Report is provided as Confidential Attachment 1 to this report.
- 15. The recommended tender best satisfied the City's requirements in terms of:
 - a) Meeting or exceeding the qualitative assessment benchmark
 - b) Proven capacity and capability to undertake the work
 - c) Satisfying reference checks from previous and current clients; and
 - d) Providing the best value for money outcome.
- 16. The Evaluation Panel has recommended Avantgarde Technology's tender for Datacentre Services as the preferred Tender.
- 17. The basis of the contract is to engage the Contractor on 60 monthly payments to undertake the supply and implementation of Datacentre Services.
- 18. The contract is proposed to be for five years.

APPLICABLE LAW

19. Section 3.57 of Local Government Act 1995. Part 4 of the Local Government (Functions and General) Regulations 1996.

APPLICABLE POLICY

20. Purchasing Instruction CEOI7 has been followed and complied with.

APPLICABLE STRATEGIES

21. Nil.

STAKEHOLDER ENGAGEMENT

22. Internal Stakeholders have not been engaged as internal staff experiences will not be negatively affected. External Stakeholders were consulted, and this tender was based on recommendations from the Office of the Auditor General.

FINANCIAL CONSIDERATIONS

- 23. The budget pricing of this tender is a total of \$1,173,120 over 5 years ex GST. The proposed tender has 60 monthly payments of \$19,552 ex GST
- 24. The new tender is expected to deliver cost savings of approximately \$400,000 over five years.

SUSTAINABILITY

25. Nil.

RISK MANAGEMENT

26. **Risk**: The Contractor does not undertake the works to the requirements of Cost or Scope.

Consequence	Likelihood	Rating
Moderate	Unlikely	Low

Action/Strategy

- a. Staged works, to ensure that the City of Kalamunda and the Contractor are in alignment.
- b. Clearly defined scope of works and benchmarks developed and monitored.
- c. Staff will be heavily involved in all aspects of the project

27. **Risk**: The project does not achieve the outcomes required

Consequence	Likelihood	Rating	
Significant	Unlikely	Medium	
	<u> </u>		-

Action/Strategy

- a. At each stage of the project implementation, review capabilities against the scoped benefits
- b. Follow Change Management processes, to ensure take up and process improvement in all areas
- c. Report to Executive on a monthly basis during implementation on outcomes achieved
- d. Undertake baseline performance testing on current environment and new environment to ensure expected performance benefits and disaster recovery benefits are achieved.

CONCLUSION

- 28. The migration to new Datacentre Services will dramatically improve the performance of the City of Kalamunda's IT environment. It will positively impact:
 - a) The City's operating budget as datacentre costs will reduce by approximately \$400,000 over the five year term.
 - b) Performance of the City's server and IT environment.
 - c) Application performance, particularly the City's main Enterprise Resource Planning system. Processes and reports will be quicker to execute.
 - d) Disaster Recovery as City servers will be able to be restored more quickly if required. Backups will be more resistant to ransomware.
 - e) Business Continuity as severs will be operating on new, contemporary technologies which have the increased ability to operate with technical faults.
 - f) Reporting of system performance will be increased, as we will be provided with in depth technical performance reports.
- 29. Avantgarde Technologies Pty Ltd are recommended as the preferred supplier.

Voting Requirements: Simple Majority

RECOMMENDATION

That Council APPROVE the award of the Supply of Datacentre Services (RFT 2023) contract to Avantgarde Technologies Pty Ltd, ABN: 47 159 056 890, for the price of \$1,173,120 over 5 years (excluding GST).

10.4. Office of the CEO Reports

10.4.1. Request for Naming of Park - Mr Noel Morich

Declaration of financial / conflict of interests to be recorded prior to dealing with each item.

Previous Items

Directorate Office of the CEO Business Unit Customer and PR

File Reference

Applicant City of Kalamunda

Owner

Attachments

TYPE OF REPORT

Advocacy When Council is advocating on behalf of the community to

another level of government/body/agency

Executive When Council is undertaking its substantive role of direction

setting and oversight (eg accepting tenders, adopting plans

and budgets

Information For Council to note

Legislative Includes adopting Local Laws, Town Planning Schemes and

Policies. When Council determines a matter that directly impacts a person's rights and interests where the principles of

natural justice apply. Examples include town planning applications, building licences, other permits or licences issued under other Legislation or matters that could be subject to appeal to the State Administrative Tribunal

STRATEGIC PLANNING ALIGNMENT

Kalamunda Advancing Strategic Community Plan to 2031

Priority 1: Kalamunda Cares and Interacts

Objective 1.1 - To be a community that advocates, facilities and provides quality lifestyles choices.

Strategy 1.1.2 - Empower, support and engage all of the community.

Priority 1: Kalamunda Cares and Interacts

Objective 1.3 - To support the active participation of local communities.

Strategy 1.3.1 - Support local communities to connect, grow and shape the future of Kalamunda.

Priority 4: Kalamunda Leads

Objective 4.1 - To provide leadership through transparent governance. **Strategy 4.1.1** - Provide good governance.

Priority 4: Kalamunda Leads

Objective 4.2 - To proactively engage and partner for the benefit of community.

Strategy 4.2.1 - Actively engage with the community in innovative ways.

EXECUTIVE SUMMARY

- 1. The purpose of this report is for council to consider the results of the public advertising for the proposal to name Reserve 53723 Noel Morich Park.
- 2. The family of the late Noel Morich, who was a respected Aboriginal Elder, has submitted the request for a portion of land in the Hales Estate, Forrestfield to be named after him.
- 3. The recommendation is for Council to endorse the naming of the "Noel Morich Park", at Reserve 53723, for submission to Landgate.

BACKGROUND

- 4. The City of Kalamunda (City) received the request from the family of the Late Mr Noel Morich to name a park after Noel.
- 5. Mr Bernard (Noel) Morich was born on 30 January 1944 and moved to Forrestfield in 1979. He passed away in 2016 at the age of 72. His wife still resides at the family home.
- 6. Noel was employed at the Education Department, he worked as the sole Aboriginal Liaison Officer in the Perth Metropolitan Area, including schools in the district.
- 7. In this work he played a vital role in teaching culture and supporting Aboriginal students attending schools throughout Perth.
- 8. In his later years he was involved in many Welcome to Country's, Heritage work and was a part of the Whadjuk Working Party from the early 2000's. This group undertook significant work with the City as a part of the development undertaken at the Hartfield Park Maamba site

- 9. The family has requested the site bordered by Koda Mews and Crimson Boulevard in Forrestfield be named Noel Morich Reserve.
- 10. The Reserve (53723) is officially unnamed with Landgate having been newly created as a part of the Hales Estate.
- 11. It is currently referred to, based on the road it is on, as 'Koda Mews reserve' however this is not an official name.
- 12. The name must adhere to the requirements of Policies and Standards for Geographical Standards for Geographical Naming in Western Australia.
- 13. Mr Morich is considered a figure of local historical note and the City supports the naming of the site in recognition of the significant work he has undertaken in teaching Aboriginal history, heritage and culture in the district for close to 40 years. Additional information is provided in Attachment 1.

DETAILS AND ANALYSIS

- 14. The request has been assessed in accordance with Council Policy Governance 19: Naming of Parks, Reserves, Streets and Infrastructure.
- 15. The City undertook community engagement on the proposal from the 7 March 2022 to 1 April 2022.
- 16. The results showcased strong support for the proposed name. The Survey received 25 responses. 24 submitted in favour, 1 submitted that they were unsure Attachment 2 provides a copy of the community engagement report containing submissions. Letter from Hon Ken Wyatt attachment 3.
- 17. Officers are seeking Council approval, which would then be formally provided for approval by Landgate.

APPLICABLE LAW

- 18. Local Government Act 1995.
- 19. Section 26 and 26A of the *Land Administration Act 1997*.

APPLICABLE POLICY

- 20. Governance 19 Naming of Parks, Reserves, Streets and Infrastructure.
- 21. City of Kalamunda Reconciliation Action Plan

STAKEHOLDER ENGAGEMENT

- 22. The family of Mr Morich are supportive of the naming request.
- 23. The City has also received a letter of support (Attachment 1) from the Hon Ken Wyatt MP who worked with Mr Morich in his career at the Department of Education.
- 24. The City would be required to engage with the community by undertaking public consultation, supported by advertising across a range of mediums.

FINANCIAL CONSIDERATIONS

25. If the naming is supported Signage will be installed on site.

SUSTAINABILITY

26. Nil.

RISK MANAGEMENT

27. **Risk**: Family may be dissatisfied with the time the process takes

Consequence	Likelihood	Rating
Moderate	Unlikely	Low

Action/Strategy

Ensure community members are aware of the process and the expected time frames.

CONCLUSION

- 28. Mr Morich dedicated close to 40 years to the district, teaching culture and history and has made a significant contribution to the region.
- 29. There is substantial evidence of works undertaken by Mr Morich for the benefit of the community.

Voting Requirements: Simple Majority

RECOMMENDATION

That Council ENDORSE the naming of "Noel Morich Park", at Reserve 53723, the site bounded by Koda Mews and Crimson Boulevard in Forrestfield for submission to Landgate.

10.4.2. **Aged Care Services in Kalamunda - Future Direction**

Declaration of financial / conflict of interests to be recorded prior to dealing with each item.

Previous N/A

Items

Office of CEO Directorate

Business Unit File Reference **Applicant** Owner

Attachments Nil

TYPE OF REPORT

Advocacy When Council is advocating on behalf of the community to

another level of government/body/agency

Executive When Council is undertaking its substantive role of direction

setting and oversight (e.g. accepting tenders, adopting plans

and budgets

For Council to note Information

Legislative Includes adopting Local Laws, Town Planning Schemes and

Policies. When Council determines a matter that directly

impacts a person's rights and interests where the principles of

natural justice apply. Examples include town planning applications, building licences, other permits or licences issued under other Legislation or matters that could be subject to appeal to the State Administrative Tribunal

STRATEGIC PLANNING ALIGNMENT

Kalamunda Advancing Strategic Community Plan to 2031

Priority 1: Kalamunda Cares and Interacts

Objective 1.1 - To be a community that advocates, facilities and provides quality lifestyles choices.

Strategy 1.1.1 -- Ensure the entire community has access to information, facilities and services.

Strategy 1.1.2 - Empower, support and engage all of the community.

Priority 1: Kalamunda Cares and Interacts

Objective 1.2 - To provide a safe and healthy environment for community to enjoy.

Strategy 1.2.2 - Advocate and promote healthy lifestyle choices by encouraging the community to become more active citizens.

Priority 1: Kalamunda Cares and Interacts

Objective 1.3 - To support the active participation of local communities. **Strategy 1.3.1** - Support local communities to connect, grow and shape the future of Kalamunda.

Priority 3: Kalamunda Develops

Objective 3.2 - To connect community to key centres of activity, employment and quality amenities.

Strategy 3.2.3 - Provide and advocate for improved transport solutions and better connectivity through integrated transport planning.

Priority 4: Kalamunda Leads

Objective 4.1 - To provide leadership through transparent governance. *Strategy 4.1.1* - Provide good governance.

EXECUTIVE SUMMARY

- 1. To consider a future direction for aged care services within the City of Kalamunda as advised by the former Kalamunda Aged Care Advisory Committee (KACAC).
- 2. The former KACAC participants have highlighted as a key role going forward is for a needs analysis to be undertaken to identify service gaps in the provision of home care services to the aging community. It is envisaged that once data is gathered the City work informally with aged care advocates such as Kalamunda Aged Care Today (KACT) to develop advocacy campaigns targeted at addressing gaps in service delivery.
- 3. This report recommends Council withdraw the Kalamunda Aged Care Advisory Committee and agree to support a gap analysis to be undertaken by the City, in conjunction with community advocates. The purpose being to provide Council with a future report on the findings of the gaps analysis and an outline of any advocacy campaigns that could be undertaken if gaps in service delivery are identified.

BACKGROUND

4. In 2008 the Council adopted its first study on aged accommodation known as the Aged Accommodation Strategy 2008.

This study provided an overview of the service requirements and future needs for the aging population. A key chart estimated shortfalls in residential aged care beds by 2031 as follows:

	Requirement		Current Supply		Deficit / Over Supply		
2031	70+	Low Care	High Care	Low Care	High Care	Low Care	High Care
Kalamunda	1770	78	78	0	0	-78	-78
Lesmurdie	1879	83	83	141	4	58	-79
Gooseberry Hill	896	39	39	0	0	-39	-39
Walliston	232	10	10	0	0	-10	-10
Pickering Brook	148	7	7	0	0	-7	-7
Carmel + Canning Mills	212	9	9	15	45	6	36
Bickley,Piesse Brook, Hacketts Gully,Paulls Valley	257	11	11	0	0	-11	-11
Forrestfield	2289	101	101	65	0	-36	-101
High Wycombe	1571	69	69	87	28	18	-41
Maida Vale	707	31	31	0	0	-31	-31
Wattle Grove	511	22	22	0	0	-22	-22
Total	10292	453	453	308	77	-145	-376

Source Aged Accommodation Strategy 2008

Since 2008 low care and high care terminology no longer officially exists and are now classed as one of the same.

The forecasted need for residential aged care beds shows the City would require 906 beds to service its aging population by 2031.

Therefore, a deficit of 521 beds needed to be addressed.

Since 2008 the City has given addressing the deficit in residential aged care beds a high priority in its Strategic Community Plan and has actively focused on delivering the actions outlined in the City of Kalamunda Aged Accommodation Strategy 2008

The following table summarises the actions and results achieved to date:

Actions	Results
Lobby and present a submission	With support from Local members
to the Department of Health	and Federal Ministers residential
and Ageing for an immediate	ages care bed licenses have been
increase in residential care	increased across this region.

places, engaging the support of local Federal members	
Identify suitable land sites in the hills area that have the capacity	Target is 255 new beds
to cater for a total 225 high care and 88 low care residential	Heidelberg park – 100 beds Valencia 80 beds.
places over the next 20 years.	There is still a shortfall of 75 beds in
(Allow 0.7ha for 50 places to 1.2 for 100 places).	the hill's region.
Identify suitable land sites in the foothills area that have the	Target is 266 new beds
capacity to cater for a total 195	Gavour Road – 100 beds
high care and 71 low care	Cambridge Reserve - 100
residential places over the next	Karingal Green – 160
20 years. (Allow 0.7ha for 50 places to 1.2 for 100 places)	94 beds extra in foothills.
Encourage community	In 2015 the Aged Care Advisory
involvement in identifying possible sites for new residential	Committee was established.
care facilities.	In 2016 a site matrix of all crown
	land was analysed by community
	and the City for the purpose of
	identify suitable sites for aged care developments.
	developments.
Facilitate a planning session and	The City has had ongoing dialogue
on-going liaison with local residential care providers to	with providers and has directed providers to the various available
identify ways providers can	sites of interest.
respond to the current deficit	
and projected demand.	
Encourage service providers	The City has worked with Valencia
currently planning	and Karingal Green through their development process and will
redevelopments or developing new residential care services to	continue to prioritise planning
increase the level of high care	processes to facilitate the earliest
places to be provided.	possible delivery of future aged care
	development sites.
Identify other residential care	The KACAC developed a Stakeholder
providers interested in the possibility of developing	Analysis in 2016 which guided regular contact, networking events
residential care in the Shire of	and community forums were held
Kalamunda, promoting	which highlighted potential
appropriate opportunities that	

address current and future demand.	development opportunities within the City.
Investigate what can be done to proactively encourage residential care providers to develop new residential care places in the Shire of Kalamunda.	The City has pursued ongoing investment and attraction strategies targeting all major aged care providers in the Perth metro area when suitable sites are identified. Case in point is Heidelberg Park. The City will continue to do so as Cambridge Reserve becomes market ready and will also promote the future High Wycombe South precinct to prospective age care developers.
Encourage and progress the establishment of a new residential care facility in Kalamunda as an immediate priority.	The City has exhausted all efforts to find a suitable site in Kalamunda. The Wilkins Road site was to be the site servicing Kalamunda however the site was not approved to go forward by the Minister for Planning.

Overall, the City has achieved positive results in the provision of aged accommodation, notwithstanding the constraints faced in the hills region when it comes to aged care development.

The following table indicates the new residential beds online or expected to be online by 2031.

Facility	Beds	Status
Karingal Green High Wycombe	160	Operational
Gavour Road Wattle Grove	100	Planning approval
Heidelberg park Carmel	100+	Planning approval
Valencia Carmel	80	Construction
Cambridge reserve	100+	Land transfer phase
Total beds	540	

5. The 2008 Aged Accommodation Strategy also made very pertinent points about the hills region of Kalamunda as follows:

There are several local factors that have disadvantaged much of the City of Kalamunda area in achieving an equitable share of residential care places in the region. These include

- a) the lack of deep sewerage in the hills, high land values and geological constraints, all of which make the construction costs of a residential care facility much higher in the hills, and therefore less viable or profitable.
- b) In this environment, it is understandable why both the charitable and private sector have focused their development efforts elsewhere in the region, or metropolitan area.
- c) Realistically, the hills area of the City of Kalamunda will continue to be significantly disadvantaged in achieving any adequate level of residential care, without significant government intervention, much in the same way new residential care facilities are funded and supported in rural or remote communities, where it has also been demonstrated that it is not viable for the charitable or private sector to develop residential care facilities.
- 6. Since 2008 the City has finalised the examination of land assets across the City suitable for aged care development and can now afford to change its focus in relation to aged care servicing.

Several sites have been assessed for development and all but one are being pursued for developed. These include:

Wilkins Road	This site has been abandoned due to lack of		
Kalamunda	State Government support		
Gavour Road Wattle	This site proposed 100 beds and has recently		
Grove	lodged an MRS amendment to change the		
	conditions of the original approval.		
Valencia, Carmel	Is an expansion project currently at		
	construction phase offering additional 80 beds.		
Cambridge Reserve	Proposed 100+ beds - Is awaiting Ministerial		
Forrestfield	approval to rezone and sell the land to the City.		
Heidelberg Park	Proposed 100+ beds – Is currently in the		
Carmel	planning approval phase with the preferred		
	purchaser from the State Government.		
Karingal Green High	Has been constructed offering 160 beds.		
Wycombe.			

- 7. In October 2021, the City advised the Council it was of the view the work of identifying and facilitating aged care development land was complete, as no more suitable sites exist within the City except for private land holdings which the City has no control over.
- 8. The City advised Council that the KACAC no longer had a sustainable role and recommended the KACAC be withdrawn so resources can be redirected to new initiatives being pursued.

9. Changes Coming to Residential Aged Care Beds Allocations

The Federal Government has announced as from 1 July 2024, the residential aged care sector will start operating as a more competitive and consumer-driven market.

Places will be assigned to senior Australians from 1 July 2024.

This approach is expected to provide people with more choice over which provider delivers their care.

Bed licenses will end on 30 June 2024 and providers will no longer need an allocation of places to provide residential care. Providers will have greater control over their business decisions. They will be able to develop high quality and innovative models of care and accommodation that best meet the preferences of senior Australians.

Why these changes are important

The Aged Care Approvals Round (ACAR) no longer meets the needs of senior Australians or residential aged care providers. People can only choose from a residential care provider that has been allocated a place through an ACAR. This limits the choice for senior Australians and restricts providers' ability to grow and innovate.

Senior Australians who are considering residential aged care or changing their provider will benefit from:

- d) increased competition in the sector which will improve quality of care.
- e) greater opportunities to exercise choice.

DETAILS AND ANALYSIS

- 10. In October 2021 Council (*OCM 298/2021*) resolved to:
 - 1. REQUEST the Chief Executive Officer host a workshop in the first quarter of 2022 to review the terms of reference of the Kalamunda Aged Care Advisory Committee.
 - 2. REQUEST the Chief Executive Officer invite members of the 2019/2021 Kalamunda Aged Care Advisory Committee to participate in the workshop.
- 11. On 6th April 2022, the former members of KACAC met and discussed the future direction for the Advisory Committee.

- 12. The key points arising from the workshop were as follows:
 - a) The participants agreed the need for a formal and structured committee is no longer required and the KACAC could be withdrawn
 - b) Participants expressed a desire to stay engaged with the City on an informal basis.
 - c) The participants saw a key role for the City and the community participants was to formulate and pursue an advocacy role.
 - d) The participant's highlighted a role for the City was to stay in touch with aged care services in the district and to identify and understand gaps in home care services as more elderly people were choosing to age in their homes.
 - e) It was perceived that the City's elderly living in their homes were deficient in-home care services.
 - f) The participants recognise it was not the City's role to provide any direct services, but it was the City 's role to identify needs and gaps in service provision and to advocate for and on behalf of its elderly community where there are market failures.
 - g) The participant's agreed the City has a role in assessing perceived gaps in service delivery on behalf of our elderly residents and if these needs are in fact specific to City of Kalamunda, then the City could take a lead role in advocating for increased servicing.
- 13. It was agreed by the workshop participants to seeks Council approval to withdraw the KACAC and to allow the Chief Executive Officer to work with Kalamunda Aged Care Today and any other community advocates wishing to participate, to develop a scope for undertaking a gap analysis of home care service within the City of Kalamunda.
- 14. Once the gap analysis data has been collected then the City and the community members would develop an advocacy strategy for Council to consider.

15. **Ageing In Place**

While 'ageing in place' continues to underpin both federal and state policies and programs, there must be an integration of local level planning in the various regional planning efforts of government. This will be essential in creating local environments in which older people can age in place, with services available matching local demand and residential care places are in the right place.

At the local level there also needs to be a more coordinated approach between service providers and key agencies in service planning and delivery.

- 16. The 2008 Aged Accommodation Strategy identified that by 2031 the City of Kalamunda will need a total of 143 new CACP packages and 33 EACH package.
- 17. Since 2008 the home care system has evolved and now there are four levels of packages which are funded by the Australian Government. All care packages are individually planned and coordinated to help older people to remain living in their own homes.

In 2015 the Home and Community Care system was restructured to a demand driven with choice service. This change would enable people wishing to age in place access to homecare services they needed under level of care package they had been assessed to receive.

These care packages are as follows:

Level 1 supports people with basic care needs.

Level 2 supports people with low care needs (formerly Community Aged Care Packages).

Level 3 supports people with intermediate care needs.

Level 4 supports people with high care needs (formerly Extended Aged Care at Home and Extended Aged Care at Home Dementia packages).

18. The City has been advised by participants at the April 2022 workshop that once access to home care packages is approved, services are not being provided. It is perceived this is a common problem in the City of Kalamunda and needs to be investigated.

APPLICABLE LAW

19. Section 5.8 of the Local Government Act 1995 – Establishment of Committees.

Section 5.9 (2) (c) of the Local Government Act 1995 – Types of Committees

Section 5.11 (2) (d) of the Local Government Act 1995 – Tenure of Committee Membership.

Council can create committees and withdraw committees.

APPLICABLE POLICY

20. Nil.

STAKEHOLDER ENGAGEMENT

21. The City held a forum with members of the former Aged Care Advisory Committee to discuss the future role for the committee.

FINANCIAL CONSIDERATIONS

There may need to be funding allocated to undertake a needs assessment this will need to be scoped and will be outlined to Council in a future report.

SUSTAINABILITY

23. Nil.

RISK MANAGEMENT

24. **Risk**: Not understanding gaps in the provision of services to our aging population will create social inequity and disadvantage.

Consequence	Likelihood	Rating	
Moderate	Likely	Medium	
Action/Strategy			

Undertake assessment of gaps and develop advocacy campaigns for any gaps identified.

CONCLUSION

25. The City does not have data that can establish if there are gaps in service provision to our elderly residents choosing to age in place. This data would need to be collected and assessed before an advocacy role can be established.

Voting Requirements: Simple Majority

RECOMMENDATION

That Council:

- 1. WITHDRAW the Kalamunda Aged Care Advisory Committee.
- 2. REQUEST the Chief Executive Officer continue informal liaison with the advocates for aged care to establish a needs and gap analysis process for approval.

11. Closure